#### **AGENDA**

### **Georges River Local Planning Panel**

Thursday, 20 June 2024

4:00 PM

**Blended Meeting** 

Online and Council Chambers, Civic Centre,

Hurstville

## GEORGES RIVER LOCAL PLANNING PANEL MEETING ORDER OF BUSINESS

- 1. ON SITE INSPECTIONS
- 2. OPENING
- 3. ACKNOWLEDGEMENT OF COUNTRY

The Georges River Local Planning Panel acknowledges the Bidjigal people of the Eora Nation, who are the Traditional Custodians of all lands, waters and sky in the Georges River area. I pay my respect to Elders past and present and extend that respect to all Aboriginal and Torres Strait Islander peoples who live, work and meet on these lands.

- 4. APOLOGIES / LEAVE OF ABSENCE
- 5. NOTICE OF WEBCASTING
- 6. DISCLOSURES OF INTEREST
- 7. CONSIDERATION OF ITEM(S) AND VERBAL SUBMISSIONS
- 8. CLOSED SESSION DELIBERATION OF REPORTS
- 9. CONFIRMATION OF MINUTES

**Georges River Local Planning Panel Meeting - 20 June 2024** 

#### **REPORTS AND LPP DELIBERATIONS**

REPORT TO GEORGES RIVER LOCAL PLANNING PANEL MEETING OF THURSDAY, 20 JUNE 2024

LPP022-24 BIODIVERSITY, CHARACTER AND FORESHORE SCENIC PROTECTION AREA (FSPA) PLANNING PROPOSAL FOR GATEWAY DETERMINATION

LPP Report No	LPP022-24	Development Application No	PP2024/0002
Site Address & Ward Locality	Biodiversity, Character and Foreshore Scenic Protection Area (FSPA) Planning Proposal for Gateway Determination		
Proposed Development	Biodiversity, Character and Foreshore Scenic Protection Area (FSPA) Planning Proposal for Gateway Determination - Amendment No.9 to the Georges River Local Environmental Plan 2021		
Owners	N/A	- Refest	
Applicant	Georges River Counc	oil K <sup>eece</sup>	
Planner/Architect	N/A	LAST.	
Date Of Lodgement	N/A	nt di	
Submissions	N/A	, 10 <sup>00</sup>	
Cost of Works	N/A		
Local Planning Panel Criteria	Direction from the Minister for Planning and Public Spaces under Section 9.1 of the Environmental Planning and Assessment Act 1979 and the charter of the Georges River Local Planning Panel 2018 both specify that the Planning Proposal is to be referred to the Local Planning Panel before it is forwarded for Gateway Determination (approval).		
List of all relevant s.4.15 matters (formerly s79C(1)(a))	N/A – Planning Proposal		
List all documents submitted with this		ng Proposal Report for er and Foreshore Scen	
report for the Panel's consideration	Attachment 2: George	es River Biodiversity S	tudy
Consideration	Attachment 3: George Study	es River Foreshore Sc	enic Character
	Attachment 4: Neight (Appendix to the Fore	oourhood Character Siteshore Study)	e Survey Matrix
		v of Environmental Pla es River Local Governr	<u> </u>
		v of Environmental Pla e Georges River Local	•

Attachment 7: Letter of approval issued by the then DPIE fithe Local Housing Strategy	
	Attachment 8: Report to Environment and Planning Committee (Item ENV008-24) held 11 March 2024
	Attachment 9: Minutes of Council Meeting held 25 March 2024
	Attachment 10: Local Character Statements for land in FSPA
	Attachment 11: Local Character Statements for Local Character Clause
Report prepared by	Manager Strategic Planning and Principal Strategic Planner

#### RECOMMENDATION

- a) That the Georges River Local Planning Panel recommends to Council that the Planning Proposal No. 2024/0002 (Biodiversity, Character and FSPA) to amend the Georges River Local Environmental Plan (GRLEP) 2021 as listed in the table below, be forwarded to the Department of Planning, Housing and Infrastructure for a Gateway Determination under Section 3.34 of the *Environmental Planning and Assessment Act 1979*.
- b) That the Acting Director Environment and Planning be authorised to make minor editorial amendments to the Planning Proposal as required throughout the reporting process.
- c) That the Georges River Local Planning Panel notes that the Council is seeking exclusion of the application of the Low Rise Housing Diversity Code from the proposed Foreshore Scenic Protection Area and proposed Unique Character Area to ensure dual occupancies, manor houses, multi dwelling housing and terraces are only permitted through the Development Application process in these locations.

#### Table of Amendments

Table of Afficialities		
Item No.	Amendment to the Georges River LEP 2021	
Item 1 – Amendments to Clause 1.2 Aims of the Plan	To insert an additional aim (ee) in Clause 1.2(2) to address character and to amend (e) so that it only relates to natural, built, cultural and Aboriginal heritage of Georges River.	
Item 2 – Amendment to the objectives to the R2 Low Density Residential Zone	To amend the zone objective relating to local character in the R2 zone so that a high standard of urban design and built form that enhances local character is promoted.	
Item 3 – Amendment to the objectives to the R3 Medium	To amend the zone objective relating to local character in the R3 zone so that a high standard of urban design and built form that enhances local character is promoted.	

	Density Residential Zone	
	Item 4 – Additional objective to the RE1 Public Recreation & RE2 Private Recreation Zones	To insert a new objective in the zone objectives for the RE1 and RE2 zones to protect the environmental values of the land, in particular areas of high biodiversity significance.
	Item 5 – Clause 4.1 Minimum Subdivision Lot Size and Lot Size Map	To amend the Lot Size Map (Sheets LSZ_001, LSZ_002, LSZ_003, LSZ_005, LSZ_006, LSZ_009, LSZ_011 and LSZ_012) to increase the lot size requirements for areas proposed to be added to the proposed Foreshore Scenic Protection Area (FSPA) and/or Unique Character Areas (UCAs) from 450sqm (Area G) to 700sqm (Area Q).
	Item 6 – Clause 4.1A Minimum subdivision lot size for dual occupancies and Minimum Lot Size for Dual Occupancy Map	To amend Clause 4.1A and the Minimum Lot Size for Dual Occupancy Map (Sheets LSD_001, LSD_002, LSD_003, LSD_005, LSD_006, LSD_009, LSD_011 and LSD_012) to increase the minimum lot size requirements for dual occupancies for areas proposed to be added to the proposed FSPA and/or UCAs from 650sqm (Area O) to 1000sqm (Area U).
of the charge is and a constant of the charge is and a constant of the charge is and a constant of the charge is an a constant of the charge is a constant of the charge is an a constant of the charge is a c	Item 7 – Clause 4.1B Minimum lot sizes and special provisions for certain dwellings	To amend Clause 4.1B to:  Insert a new objective to ensure that lots in the FSPA are of sufficient size to protect natural values, in particular areas of high terrestrial biodiversity value, and  Amend subclause (3) so that the
THIS ETHE REMITED COPY OF THE CEROCLES RAVER LE		Minimum Lot Size for Dual Occupancy Map and reference to Area U (1000sqm) replaces the reference to the FSPA so Area U is applied to the existing FSPA, proposed FSPA and the proposed UCAs.
	Item 8 – Clause 4.4 Floor space ratio and Floor Space Ratio Map (map change only)	To amend the Floor Space Ratio Map (Sheets FSR_001, FSR_002, FSR_003, FSR_005, FSR_006, FSR_009, FSR_011 and FSR_012) to reduce the maximum permissible FSR from 0.55:1 to 0.5:1 for R2 zoned land located within the existing FSPA, proposed FSPA and the proposed UCAs for all development typologies. No change is proposed to the provisions of Clause 4.4 Floor space ratio.

	Item 9 – Clause 4.4A - Exceptions to floor space ratio—certain residential accommodation and Floor Space Ratio Map	To amend Clause 4.4A to introduce two additional FSR sliding scales (two additional tables) relating to dwelling houses and dual occupancies respectively for R2 zoned land located within the existing FSPA, proposed FSPA and the proposed UCAs in response to the reduction in maximum FSR from 0.55:1 and 0.5:1. The applicable areas are proposed to be identified as "Area 7" on the Floor Space Ratio Map.
	Item 10 – Clause 6.6 Foreshore Scenic Protection Area and Foreshore Scenic Protection Area Map	To amend Clause 6.6 and the associated Foreshore Scenic Protection Area Map to ensure that the role of the FSPA focuses on foreshore scenic character.
	Item 11 – Amendment to Clause 6.10 Design Excellence	To amend Clause 6.10 to introduce consideration of the visual amenity and visual impacts when viewed from the foreshore and waterway of the Georges River and local character.
THE SE THE PRINTED COPY OF THE EBROCKS BUILDED.	Item 12 – Amendments to Clause 6.12 Landscaped areas in certain residential and conservation zones	<ul> <li>Inserting new objectives relating to the LGA-wide protection and improvement of native vegetation, habitats, threatened species and the green and vegetated character of the LGA,</li> <li>Increasing the minimum landscaped area requirement for dwelling houses and dual occupancies by 5% to 30% and 35% respectively for R2 zoned land located within the existing FSPA, proposed FSPA and the proposed UCAs, and</li> <li>Introducing a minimum 20% landscaped area requirement for multi dwelling housing, terraces and manor housing in response to the NSW Government's Low and Mid-Rise Housing proposal.</li> </ul>
	Item 13 – Introduction of Clause 6.19 Terrestrial Biodiversity and associated mapping	To insert a new local provision in Part 6 Additional Local Provisions titled "Terrestrial Biodiversity" aimed at protecting areas of high biodiversity value. The new provision will be accompanied by a Terrestrial Biodiversity Map.

Item 14 – Introduction of Clause 6.20 Unique Character Area and associated mapping	To insert a new local provision in Part 6 Additional Local Provisions titled "Unique Character Area" to provide statutory protection to the proposed UCAs. The new local provision will be accompanied by a Unique Character Area Map.
Item 15 – Exclusion from Complying Development under the Low Rise Housing Diversity Code	Exclude the application of the Low Rise Housing Diversity Code from the proposed FSPA and proposed UCAs to ensure dual occupancies, manor houses, multi dwelling housing and terraces are only permitted through the DA process.

## **Executive Summary** PROPOSAL

- 1. This Planning Proposal (PP) (known as the Biodiversity, Character and Foreshore Scenic Protection Area Planning Proposal) comprises of the following components:
  - (a) **Biodiversity:** Introduce new biodiversity objectives, planning provision and mapping overlay to preserve and protect areas of moderate and high local terrestrial biodiversity values as identified by the *Biodiversity Study*,
  - (b) **Unique Character Area:** Introduce new local character objectives, planning provision and mapping overlay to provide statutory protection to Unique Character Areas (UCAs) as identified by the *Foreshore Scenic Character Study*,
  - (c) **Foreshore Scenic Protection Area:** Amend the existing *Clause 6.6 Foreshore Scenic Protection Area* (FSPA) local provision and the existing mapped extent to ensure the role of the FSPA focuses on foreshore scenic character as identified by the *Foreshore Scenic Character Study*,
  - (d) **Design Excellence:** Amend existing *Clause 6.10 Design Excellence* local provision to consider visual amenity, visual impacts and the local character of developments when viewed from the foreshore and waterway of the Georges River,
  - (e) Lot Size:
    - (i) Retain existing lot size requirements within areas proposed to be removed from the existing FSPA as follows:
      - a) Subdivision lot size: 700sqm
      - b) Dual occupancy lot size: 1,000sqm
    - (ii) Increase lot size requirements for areas proposed to be added to the proposed FSPA and/or UCAs as follows:
      - a) Increase subdivision lot size from 450sqm to 700sqm
      - b) Increase dual occupancy lot size from 650sqm to 1,000sqm
    - (iii) Insert objectives to ensure that lots in the proposed FSPA are of sufficient size to protect natural values, in particular areas of high terrestrial biodiversity value,
  - (f) Floor Space Ratio: Reduce the maximum permissible Floor Space Ratio (FSR) for R2 Low Density Residential zoned land located within the existing FSPA, proposed FSPA and the proposed UCAs from 0.55:1 for dwelling houses and 0.6:1 for dual occupancies to 0.5:1 for all development typologies, and
  - (g) Landscaping:
    - (i) Amend the existing Clause 6.12 Landscaped areas in certain residential and conservation zones local provision through the insertion of new objectives to:
      - a) Protect, maintain and improve the diversity and condition of native vegetation and habitats across the Local Government Area (LGA),

- b) Encourage the recovery of threatened species and their communities, populations and habitats across the LGA, and
- Retain and strengthen the green and leafy character of the LGA, including trees in the private domain that contribute to local character and visual amenity,
- (ii) Increase the minimum landscaped area requirement for dwelling houses and dual occupancies by 5% to 30% and 35% respectively for land zoned R2 Low Density Residential located within the existing FSPA, proposed FSPA and the proposed UCAs, and
- (iii) Introduce a minimum 20% landscaped area requirement for multi dwelling housing, terraces and manor houses across the LGA in response to the NSW Government's *Low and Mid-Rise Housing* proposal.
- 2. The PP applies to land covered by the Georges River Local Environmental Plan 2021 (GRLEP) as shown in **Figure 1**.
- 3. A copy of the PP is included in **Attachment 1** to this report. The PP is accompanied by the following attachments:

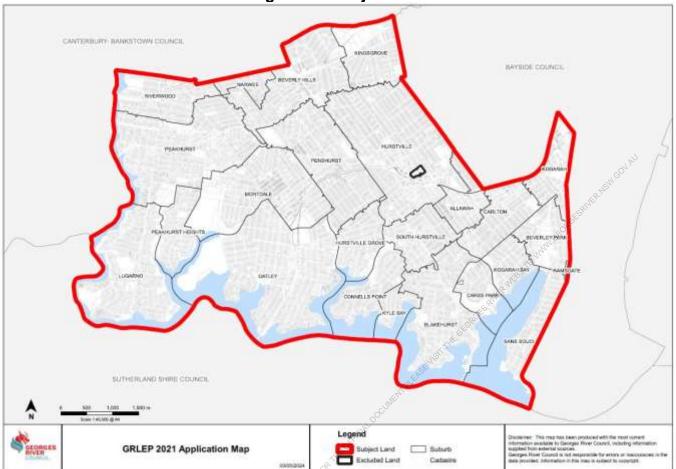
Table 1 - List of Attachments to the PP

Table 1 – List of Attachments to the FF		
Attachment No.	Document Name	
Attachment 1	Planning Proposal Report for PP2024/0002 – Biodiversity, Character and	
	Foreshore Scenic Protection Area	
Attachment 2	Georges River Biodiversity Study	
Attachment 3	Georges River Foreshore Scenic Character Study	
Attachment 4	Neighbourhood Character Site Survey Matrix (Appendix to the Foreshore	
	Study)	
Attachment 5	Review of Environmental Planning Provisions for Biodiversity in Georges	
	River Local Government Area (June 2023)	
Attachment 6	Review of Environmental Planning Provisions for Local Character in the	
	Georges River Local Government Area (June 2023)	
Attachment 7	Letter of approval issued by the then DPIE for the Local Housing Strategy	
Attachment 8	Report to Environment and Planning Committee (Item ENV008-24) held 11	
	March 2024	
Attachment 9	Minutes of Council Meeting held 25 March 2024	
Attachment 10	Local Character Statements for land in FSPA	
Attachment 11	Local Character Statements for Local Character Clause	

- 4. It is recommended that the Georges River Local Planning Panel (LPP) recommends that Council resolve to submit this PP to the Department of Planning, Housing and Infrastructure (DPHI) for a Gateway Determination.
- 5. The LPP is to note that as part of this PP, Council is requesting the DPHI to exclude the application of the *Low-Rise Housing Diversity Code* from the proposed FSPA and proposed UCAs to ensure dual occupancies, manor houses, multi dwelling housing and terraces are only permitted through the Development Application (DA) process.

#### **SITE PLAN**

Figure 1 – Subject Land



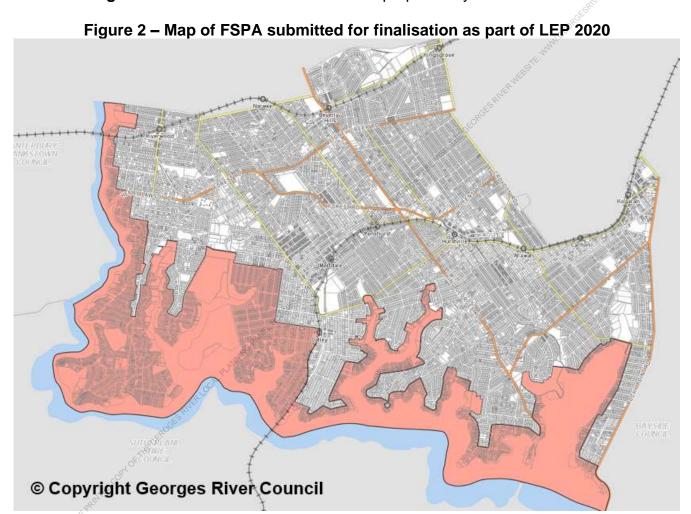
#### REPORT IN FULL

#### **BACKGROUND**

#### **Draft Georges River Local Environmental Plan 2020**

- 6. The consolidated Local Environmental Plan (LEP) for the Georges River Local Government Area (LGA), also known as draft LEP 2020, was publicly exhibited and finalised for plan-making in 2020.
- 7. The draft LEP 2020 had originally proposed to reduce the extent of the existing FSPA in the former Hurstville LGA. The minimum lot size required for dual occupancy developments in the areas removed from the FSPA was also proposed to be reduced from 1,000sqm to 650sqm, which would have enabled increased development potential (i.e., eligible for dual occupancies) for 742 sites.
- 8. The reduced FSPA extent was endorsed by the then Department of Planning, Industry and Environment (DPIE) through its Gateway Determination of the draft LEP 2020 before the proposal was placed on public exhibition.
- 9. The draft LEP 2020 was publicly exhibited from 1 April to 31 May 2020 (inclusive) and a total of 1,153 community submissions were received. Over 400 submissions objected to the removal of properties within the FSPA due to concerns for overdevelopment as a result of the increased dual occupancy development potential and the loss of vegetation and biodiversity.

- 10. As the planning proposal authority, the Georges River Local Planning Panel (LPP) considered the draft LEP 2020 for finalisation at its meeting dated 25 and 26 June 2020.
- 11. To address the concerns raised by the submissions in relation to the FSPA, the LPP made the following amendments to the draft LEP 2020 before it was submitted to the then DPIE for final plan-making, including:
  - (a) Increase the minimum landscaped area requirements for dual occupancies (non-FSPA) to 25% and dual occupancies (FSPA) to 30% and to ensure new developments are accompanied by increased planting and vegetation,
  - (b) Insert a new local provision to protect trees in the R2 and R3 zones, and
  - (c) Retain the existing extent of the FSPA in the Hurstville LEP while expanding the FSPA to the former Kogarah LGA in accordance with the as-exhibited version. Refer **Figure 2** below for the final FSPA extent proposed by the draft LEP 2020.



12. In addition, further investigation of the role, extent and zoning of the FSPA was requested by the LPP in its recommendation:

The Panel recommends that Council as part of the preparation of the draft Local Environmental Plan in 2021/2022, further define the role, mapped extent and zoning of the FSPA, in both the former Hurstville and Kogarah Local Government Areas, having regard to those properties and ridge lines visible to and from the Georges River and its tributaries, and associated environmental protection applying to those areas in order to better reflect the objectives of Clause 6.7 of the Georges River Local Environmental Plan 2020. This may include the consideration of additional environmental protection zones or modifications of the FSPA.

13. The draft LEP 2020 was gazetted on 24 September 2021 and came into effect as the Georges River Local Environmental Plan 2021 (GRLEP) on 8 October 2021. The post-exhibited amendments of increasing the landscaped area for dual occupancies and the retention of the FSPA in the Hurstville LEP were adopted in the GRLEP while the local provision relating to the protection of trees in the R2 and R3 zones was not supported by DPIE and it was removed by the NSW Parliamentary Counsel's Office through the planmaking process, as it had not been subject to public exhibition.

#### **Biodiversity Study**

- 14. In 2021, Total Earth Care prepared an LGA-wide *Georges River Biodiversity Study* (refer to **Attachment 2**) to identify the key biodiversity values within the LGA by assessing the diversity of flora and fauna present, analysing historical changes and identifying key opportunities to protect and conserve biodiversity.
- 15. In addition to providing a holistic and LGA-wide assessment of the current biodiversity values, conditions, locations and opportunities, the *Biodiversity Study* will also inform amendments to the GRLEP 2021, the *Georges River Development Control Plan 2021* (GRDCP) and other relevant environmental strategies.
- 16. The key planning-related recommendations are summarised as follows:
  - (a) Develop biodiversity controls in the LEP as the Georges River LGA does not have a dedicated provision to protect existing moderate to high value biodiversity,
  - (b) Develop a Habitat Connectivity Plan to inform the planning of the Green Grid across the LGA.
  - (c) Develop and implement initiatives for private landholders to improve vegetation condition and extend street tree canopy onto private land, and
  - (d) Develop and implement a planting plan to increase the tree canopy in streets corridors.
- 17. The *Biodiversity Study* was noted by Council at its meeting dated 28 June 2021 (refer report to the Environment and Planning Committee Item ENV025-21).

#### **Foreshore Scenic Character Study**

- 18. In accordance with the LPP's recommendation, the *Foreshore Scenic Character Study* (*Foreshore Study*, refer to **Attachments 3 & 4**) was prepared by Ethos Urban in 2021 to further investigate the mapped extent and zoning of the FSPA.
- 19. This is achieved through further clarifying the character typologies present in the visual catchment to and from the Georges River by building upon the existing evidence base provided by the *Foreshore Strategic Directions Paper* (2018).
- 20. A comprehensive overview of the *Foreshore Study* was provided in the report to Environment and Planning Committee (Item ENV024-21) held 15 June 2021. The *Foreshore Study* has recommended amendments to the GRLEP 2021 and accompanying GRDCP 2021.
- 21. The key recommendations to the GRLEP 2021 are summarised as follows:
  - (a) The existing FSPA control is not working as it tries to address too many planning considerations.
  - (b) Revise the FSPA extent to exclude areas that:
  - (i) Are not visible from the river, and/or
  - (ii) Do not contribute to the scenic character of the river,
  - (c) Revise the objectives of the FSPA clause to focus on scenic character,

- (d) Introduce a new standalone provision in the LEP to protect and enhance biodiversity as informed by the findings of the *Biodiversity Study*,
- (e) Introduce a new overlay to identify Unique Character Areas (UCAs) that require greater protection,
- (f) Retain the dual occupancy lot size of 1,000sqm and 30% landscaped area in the FSPA and UCAs, and
- (g) Council to consider seeking exemption from the Low Rise Housing Diversity Code for the above areas.
- 22. In light of the *Foreshore Study*'s findings, recommendations for a set of planning controls relating to the FSPA, biodiversity and local character have been developed by Ethos Urban in collaboration with Total Earth Care.

#### **Community Information Webinar**

- 23. On 3 August 2021, a community information webinar was held to present the findings and recommendations of the *Biodiversity Study* and *Foreshore Study*.
- 24. The online webinar comprised of two presentations by the technical consultants (Ethos Urban and Total Earth Care) of the respective Studies followed by an interactive question and answer sessions where the community asked questions of Council's project team and presenters. A total of 56 community members registered and attended the webinar. The key issues raised by the attendees are summarised as follows:
  - (a) The preparation of a Biodiversity Strategy should be prioritised in accordance with the recommended actions of the *Biodiversity Study*,
  - (b) The trees and vegetation in backyards are equally as important as parks and reserves for wildlife, especially the protection of mature, hollow-bearing trees,
  - (c) The reduction of the FSPA will lead to overdevelopment and loss of trees, and
  - (d) The existing FSPA acts as a buffer that protects the biodiversity of Oatley Park and should not be reduced.
- 25. Furthermore, there was a strong request for the community to be involved in the process of implementing the recommendations of the *Foreshore Study*. In particular, the attendees requested for the extent of the recommended FSPA to be reviewed and revised by Ethos Urban, as well as the inclusion of community input in the development of planning controls.

#### **Pre-exhibition Community Consultation**

- 26. Subsequently pre-exhibition consultation with the Georges River community was conducted for the purpose of inviting community input into the preparation of planning controls relating to biodiversity, local character and the FSPA.
- 27. The pre-exhibition consultation period commenced on 17 October 2022 and concluded on 31 March 2023 (inclusive). The consultation period lasted for a total of 24 weeks.
- 28. A total of 325 submissions were received during the pre-exhibition consultation period.
- 29. The majority of community submissions objected to any changes to existing planning controls. Four (4) recurring themes were identified throughout the objections received:
  - (a) <u>Natural environment</u> Objects to the proposed changes because it will destroy the natural environment by allowing more development. Submissions also request better protection of the environment but provide no consideration of the proposed biodiversity controls.

- (b) <u>Density</u> Objects to any increase in density or new development in general. Issues including traffic congestion, old sewers, poor amenity and loss of existing 'exclusivity' are also raised as the negative impacts of increasing housing and density.
- (c) <u>Lot size</u> Objects to the reduction of existing lot size requirements and new development that will increase density.
- (d) <u>Local character</u> Objects to the proposed changes due to concerns about local character being destroyed by new development. Submissions also request stronger protection of local character but provide no consideration on the proposed local character controls.
- 30. In addition, a Lot Size Poll was conducted for properties which are currently located within the FSPA but would not be included in the proposed UCAs or the amended FSPA. A total of 178 responses have been received on the Lot Size Poll. The majority of the responses seek to retain existing lot size requirements in the areas excluded from the proposed FSPA and UCAs.

#### **Recommended Planning Controls**

- 31. The Foreshore Study and the Biodiversity Study made a number of recommendations, including changes to the GRLEP and the GRDCP to address many of the current gaps and issues to appropriately protect and enhance the values of biodiversity, local character and scenic qualities of the Georges River.
- 32. The recommended planning controls are outlined in two reports:
  - (a) Review of Environmental Planning Provision's for Biodiversity in Georges River Local Government Area (June 2023) (Attachment 5), and
  - (b) Review of Environmental Planning Provisions for Local Character in Georges River Local Government Area (June 2023) (Attachment 6).

#### NSW Government's Conditions of Approval for the Georges River Local Housing Strategy

- 33. On 23 June 2021, a letter of approval was issued by the then DPIE for the *Georges River Local Housing Strategy*. The approval is subject to Council addressing a set of Consent Conditions (refer **Attachment 7**).
- 34. Specifically, requirement Condition No. 15 required Council to submit a planning proposal in 2022 to DPHL which will amend the GRLEP 2021 in accordance with the recommendations of the *Foreshore Study*:

Subject to completing appropriate studies, including the Biodiversity Study, Council is to bring forward a Planning Proposal in 2022 to implement Council's Foreshore Scenic Character Review. The Planning Proposal is to be supported by further evidence, including data on the number of affected lots and potential yield, to assess the potential benefits and of the proposed amendments to minimum subdivision lot sizes and changes to the Foreshore Protection Area.

#### Council resolution dated 25 March 2024

35. In response to the submissions received from the community during the pre-exhibition consultation period, the Council at its Environment and Planning Committee meeting on 11 March 2024 considered a report (ENV008-24) that summarised the submissions received, assessed whether an amendment to the draft planning controls was required and detailed the components of the Planning Proposal including post-consultation amendments. A copy of the report is in **Attachment 8**.

- 36. Council resolved (CCL015-24) at its meeting held 25 March 2024 to adopt the minutes of the Environment and Planning Committee (held 11 March 2024) as follows:
  - (a) That Council notes the outcomes of the pre-exhibition community consultation conducted for the proposed implementation of the Biodiversity Study and Foreshore Scenic Character Study.
  - (b) That Council endorses the preparation of the Biodiversity and Character Planning Proposal to amend the Georges River Local Environmental Plan 2021, comprising of the following components:
    - Introduce new biodiversity planning provision and mapping overlay to preserve and protect areas of moderate and high terrestrial biodiversity values,
    - (ii) Introduce new local character planning provision and mapping overlay to provide statutory protection to Unique Character Areas (UCAs),
    - (iii) Amend the existing Foreshore Scenic Protection Area (FSPA) planning provision and mapped extent to ensure the role of the FSPA focuses on foreshore scenic character,
    - (iv) Retain existing lot size requirements within areas removed from the existing FSPA as follows:
      - a. Subdivision lot size: 700sqm
      - b. Dual occupancy lot size: 1,000sqm
    - (v) Increase lot size requirements for areas proposed to be added to the proposed FSPA and/or UCAs as follows:
      - a) Increase subdivision lot size from 450sqm to 700sqm
      - b) Increase dual occupancy lot size from 650sqm to 1,000sqm
    - (vi) Reduce the maximum permissible FSR for R2-zoned land located within the existing FSPA, proposed FSPA and the proposed UCAs from 0.55:1 for dwelling houses and 0.6:1 for dual occupancies to 0.5:1 for all development typologies,
    - (vii) Amend the landscaped area planning provision to:
      - a) Protect, maintain and improve the diversity and condition of native vegetation and habitats across the Local Government Area (LGA),
      - b) Encourage the recovery of threatened species and their communities, populations and habitats across the LGA, and
      - Retain and strengthen the green and leady character of the LGA, including trees in the private domain that contribute to local character and visual amenity,
    - (viii) Increase the minimum landscaped area requirement for dwelling houses and dual occupancies by 5% to 30% and 35% respectively for R2-zoned land located within the existing FSPA, proposed FSPA and the proposed UCAs,
    - (ix) Introduce minimum 20% landscaped area requirement for multi dwelling house, terraces and manor houses in response to the NSW Government's Low and Mid-Rise Housing Reform, and
    - (x) Request Department of Planning, Housing and Infrastructure to exclude the application of the Low-Rise Housing Diversity Code from the proposed FSPA and proposed UCAs to ensure dual occupancies, manor houses, multi dwelling housing and terraces are only permitted through the Development Application process.
  - (c) That all persons who made a submission be advised of Council's decision.

#### **PROPOSAL**

37. A draft PP to amend the GRLEP has been prepared and is provided in **Attachment 1** to this report. The PP is known as the Biodiversity, Character and Foreshore Scenic Protection Area (FSPA) PP and will be Amendment No.9 to the GRLEP.

- 38. The PP has been prepared to amend various clauses and maps to the GRLEP 2021 to implement the recommendations of the Biodiversity Study and Foreshore Study in accordance with the approval conditions of the Local Housing Strategy. The implementation of the recommendations also require two additional clauses (relating to local character and biodiversity) as well as two additional maps.
- 39. The PP applies to land covered by the GRLEP 2021 as shown in Figure 1 above. The GRLEP 2021 does not apply to land identified as "Deferred Matter" on the GRLEP Land Application Map which consists of the Westfield's site within the Hurstville City Centre.

#### **Scope of Amendments**

- **Table 2** below provides an overview of the amendments proposed by this PP.
- 41. The proposed amendments (and the reasons for the amendments) are detailed within the Planning Proposal Report provided in Attachment 1.

Table 2 – List of amendments proposed by this PP			
Item	Amendment to the GRLEP		
Item 1 – Amendments to	Amendments proposed by this PP are shown in red text:		
Clause 1.2 Aims of the	Clause 1.2 – Aims of Plan		
Plan	(1) This Plan aims to make local environmental planning		
To insert an additional aim	provisions for land in Georges River in accordance with the		
(ee) in Clause 1.2(2) to	relevant standard environmental planning instrument under		
address character and to	section 3.20 of the Act,		
amend (e) so that it only	(2) The particular aims of this Plan are as follows—		
relates to natural, built,	(aa) to protect and promote the use and development of		
cultural and Aboriginal	land for arts and cultural activity, including music and		
heritage of Georges River.	other performance arts,		
	(a) to provide for housing choices to cater for changing		
	demographics and population needs,		
	(b) to provide for a range of business uses which promote	÷	
	employment and economic growth and contribute to		
	the viability and vibrancy of centres,		
	(c) to promote and facilitate an ecologically and		
	the viability and vibrancy of centres, to promote and facilitate an ecologically and economically sustainable and vegetated urban environment in which the needs and aspirations of the		
	environment in which the needs and aspirations of the	÷	
- Ruli	community are realised,		
octi	(d) to provide for a range of recreational, social, cultural		
W. Cather	and community service opportunities to meet the need	<i>l</i> s	
· OF The	of the Georges River community,		
COET.	(e) to protect and preserve the natural, built, cultural and		
MILE	Aboriginal heritage of Georges River- <del>and to build upor</del>	7	
THS 5 THE REMITED CON OF THE BEACHES AND	and enhance the character of local areas,		
EET	(ee) to respect the character of Georges River communities	S,	
KK.	(f) to promote a high standard of urban design and built		
	101111,		
	(g) to protect, preserve and enhance the natural landform	,	
	vegetation and open space, especially foreshores or	,	
	bushland, in order to maintain landscape amenity and		
	public access and use,		
	(h) to protect, maintain and improve waterway health to		
	achieve the environmental values of the community		
	and uses for waterways,		
	(i) to facilitate infrastructure to support new development,		
	(j) to promote and facilitate transit-oriented development		
	that encourages the use of public transport, cycling an	IU	
	walking.		

#### Item Item 2 - Amendment to

#### the objectives to the R2 **Low Density Residential** Zone

To amend the zone objective relating to local character in the R2 zone so that a high standard of urban design and built form that enhances local character is promoted.

#### Amendment to the GRLEP

Amendments proposed by this PP are shown in red text:

#### Zone R2 Low Density Residential

- Objectives of zone
  - To provide for the housing needs of the community within a low density residential environment.
  - To enable other land uses that provide facilities or services to meet the day to day needs of residents.
  - To promote a high standard of urban design and built form that enhances the local character of the suburb and achieves a high level of residential amenity.
  - To provide for housing within a landscaped setting that enhances the existing environmental character of the Georges River local government area.

#### Item 3 - Amendment to the objectives to the R3 **Medium Density Residential Zone**

To amend the zone objective relating to local character in the R3 zone so that a high standard of urban design and built form that enhances local character is promoted.

Amendments proposed by this PP are shown in red text?

#### **Zone R3 Medium Density Residential**

- Objectives of zone
  - To provide for the housing needs of the community within a medium density residential environment.
  - To provide a variety of housing types within a medium density residential environment.
  - To enable other land uses that provide facilities or services to meet the day to day needs of residents.
  - To enable other land uses that contribute to the vibrancy of the neighbourhood.
  - To promote a high standard of urban design and built form that enhances the local character of the suburb and achieves a high level of residential amenity.
  - To provide for housing within a landscaped setting that enhances the existing environmental character of the Georges River local government area.

#### Item 4 – Additional objective to the RE1 **Public Recreation & RE2 Private Recreation Zones**

To insert a new objective in the zone objectives for the RE1 and RE2 zones to protect the environmental values of the land, in particular areas of high biodiversity significance.

Amendments proposed by this PP are shown in red text:

#### Zone RE1 Public Recreation

- Objectives of zone
  - To enable land to be used for public open space or recreational purposes.
  - To provide a range of recreational settings and activities and compatible land uses.
  - To protect and enhance the natural environment for recreational purposes.
  - To protect the environmental values of the land, in particular areas of high biodiversity significance

#### Zone RE2 Private Recreation

- Objectives of zone
  - To enable land to be used for private open space or recreational purposes.
  - To provide a range of recreational settings and activities and compatible land uses.
  - To protect and enhance the natural environment for recreational purposes.
  - To ensure the scale, density and form of development reflects the nature of the recreational use of the land and is compatible with the surrounding urban form and natural setting.
  - To protect the environmental values of the land, in particular areas of high biodiversity significance.

#### **Item** Item 5 - Clause 4.1

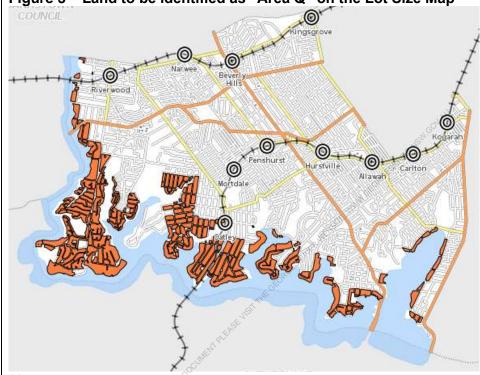
#### **Minimum Subdivision** Lot Size and Lot Size Map

To amend the Lot Size Map (Sheets LSZ 001, LSZ\_002, LSZ\_003, LSZ\_005, LSZ\_006, LSZ\_009, LSZ\_011 and LSZ\_012) to increase the lot size requirements for areas proposed to be added to the proposed Foreshore Scenic Protection Area (FSPA) and/or Unique Character Area (UCAs) from 450sqm (Area G) to 700sqm (Area Q).

#### Amendment to the GRLEP

Mapping change only - Lot Size Map.

The proposed "Area Q" applies to land within the existing FSPA, proposed FSPA and the proposed UCAs as shown in Figure 3 below. Figure 3 – Land to be identified as "Area Q" on the Lot Size Map



Note:

- No word changes to Clause 4.1 Minimum subdivision lot size
- The existing subdivision lot size requirements in the GRLEP within areas removed from the existing FSPA will be retained as 700sqm (Area Q).

Item 6 - Clause 4.1A Minimum subdivision lot size for dual occupancies and **Minimum Lot Size for Dual Occupancy Map** To amend Clause 4.1A and the Minimum Lot Size for Dual Occupancy Map (Sheets LSD\_001, LSD\_002, LSD\_003, LSD\_005, LSD\_006, LSD 009, LSD 011 and LSD\_012) to increase the minimum lot size requirements for dual occupancies for areas proposed to be added to the proposed FSPA and/or

UCAs from 650sqm (Area

O) to 1000sqm (Area U).

Amendments proposed by this PP are shown in red text:

#### Clause 4.1A Minimum subdivision lot size for dual occupancies

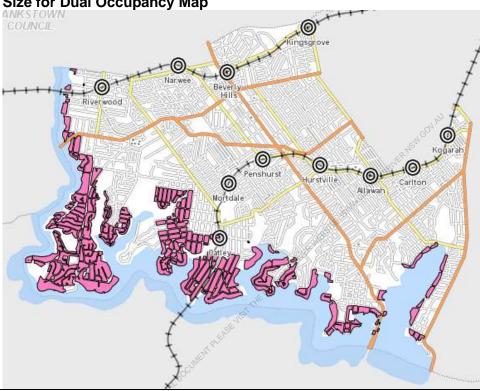
- (2) Despite clauses 4.1 and 4.1B, development consent may be granted for the subdivision of land
  - in Zone R2 Low Density Residential, Zone R3 Medium Density Residential or Zone R4 High Density Residential if
    - there is a dual occupancy on the land that was lawfully erected or a dual occupancy is proposed on the land, and
    - (ii) the lot size for each resulting lot will be at least 300 square metres, or
  - (b) on land identified as "Area U" on the Minimum Lot Size for Dual Occupancy Map in the Foreshore Scenic Protection Area on land as identified as on the Foreshore Scenic Protection Area Map if
    - there is a dual occupancy on the land that was lawfully erected or a dual occupancy is proposed on the land,
    - (ii) the lot size for each resulting lot will be at least 430 square metres.

The above amendment is supported by an amendment to the *Minimum* Lot Size for Dual Occupancy Map where the proposed "Area U" applies **Item** 

#### Amendment to the GRLEP

to land within the existing FSPA, proposed FSPA and the proposed UCAs as shown in **Figure 4** below.

Figure 4 – Land to be identified as "Area U" on the Minimum Lot Size for Dual Occupancy Map



#### Item 7 – Clause 4.1B Minimum lot sizes and special provisions for certain dwellings

To amend Clause 4.1B to:

- Insert a new objective to ensure that lots in the FSPA are of sufficient size to protect natural values, in particular areas of high terrestrial biodiversity value, and
- Amend subclause (3) so that the Minimum
   Lot Size for Dual
   Occupancy Map and
   reference to Area U
   (1000sqm) replaces
   the reference to the
   FSPA so Area U is
   applied to the existing
   FSPA, proposed
   FSPA and the
   proposed UCAs.

Amendments proposed by this PP are shown in red text:

## Clause 4.1B Minimum lot sizes and special provisions for certain dwellings

- (1) The objectives of this clause are as follows—
  - (a) to ensure that lots for residential accommodation are of sufficient size to accommodate proposed dwellings, setbacks to adjoining residential land, private open space and landscaped areas, driveways and vehicle manoeuvring areas.
  - (b) to ensure that dual occupancies in Zone R2 Low Density Residential retain the general low-density scale and character of existing single dwelling development,
  - (c) to ensure that multi dwelling housing in Zone R3 Medium Density Residential retain the general medium-density scale and character of existing multi dwelling development,
  - (d) to minimise any likely adverse impact of the development on the amenity of the area,
  - (e) where an existing lot is inadequate in terms of its area or width—to require the consolidation of 2 or more lots.
  - (f) To ensure that lots in the FSPA are of sufficient size to protect natural values, in particular areas of high terrestrial biodiversity value.
- (3) Development consent must not be granted for the erection of a dual occupancy in "Area U" on the Minimum Lot Size for Dual Occupancy Map in the Foreshore Scenic Protection Area as identified on the Foreshore Scenic Protection Area Map unless the lot has an area of at least 1,000 square metres as shown on the Lot Size for Dual Occupancy Map.

## Item 8 – Clause 4.4 Floor space ratio and Floor

Mapping change only - Floor Space Ratio Map.

#### Item

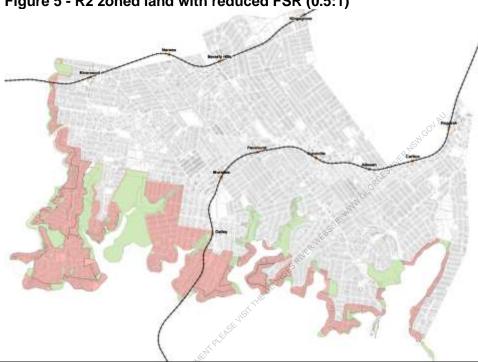
## Space Ratio Map (map change only)

To amend the Floor Space Ratio Map (Sheets FSR 001, FSR 002, FSR 003, FSR 005, FSR 006, FSR 009, FSR 011 and FSR 012) to reduce the maximum permissible FSR from 0.55:1 to 0.5:1 for R2 zoned land located within the existing FSPA, proposed FSPA and the proposed UCAs for all development typologies. No change is proposed to the provisions of Clause 4.4 Floor space ratio.

#### Amendment to the GRLEP

The reduction in maximum permissible FSR from 0.55:1 to 0.5:1 is to be applied to R2 zoned land located within the existing FSPA, proposed FSPA and the proposed UCAs as shown in **Figure 5** below.

Figure 5 - R2 zoned land with reduced FSR (0.5:1)



# Item 9 – Clause 4.4A Exceptions to floor space ratio—certain residential accommodation and Floor Space Ratio Map

To amend Clause 4.4A to introduce two additional FSR sliding scales (two additional tables) relating to dwelling houses and dual occupancies respectively for R2 zoned land located within the existing FSPA, proposed FSPA and the proposed UCAs in response to the reduction in maximum FSR from 0.55:1 and 0.5:1. The applicable areas are proposed to be identified as "Area 7" on the Floor Space Ratio Map.

Amendments proposed by this PP are shown in red text:

## Clause 4.4A Exceptions to floor space ratio—certain residential accommodation

Insert the following subclauses:

(5) The maximum floor space ratio for a dwelling house on land identified as "Area 7" on the Floor Space Ratio Map must not exceed the maximum floor space ratio specified in the table to this subclause.

#### Site area

Not more than 650 square metres

More than 650 square metres but not more than 1,000 metres More than 1,000 metres but not more than 1,500 square metres More than 1,500 square metres

#### Maximum floor space ratio

0.5:1

[(site area - 650)  $\times$  0.3 + 325]  $\div$  site area:1 [(site area - 1000)  $\times$  0.2 + 430]  $\div$  site area:1 [(site area - 1500)  $\times$  0.1 + 530]  $\div$  site area:1

(6) The maximum floor space ratio for a dual occupancy on land identified as "Area 7" on the Floor Space Ratio Map must not exceed the maximum floor space ratio specified in the table to this subclause.

#### Site area

Not more than 1,000 square metres

More than 1,000 square metres but not more than 1,500 metres More than 1,500 metres but not more than 2,000 square metres More than 2,000 square metres

#### Maximum floor space ratio

0.5:1

[(site area - 1000)  $\times$  0.3 + 500]  $\div$  site area:1 [(site area - 1500)  $\times$  0.2 + 650]  $\div$  site area:1 [(site area - 2000)  $\times$  0.1 + 750]  $\div$  site area:1

The proposed subclauses are to be applied to R2 zoned land located within the existing FSPA, proposed FSPA and the proposed UCAs as shown in **Figure 5** above.

#### **Item** Amendment to the GRLEP Note: Land located in the remainder of the LGA will retain the existing FSR – i.e. 0.55:1 for dwelling houses and 0.6:1 for dual occupancies. Item 10 - Clause 6.6 Amendments proposed by this PP are shown in red text: **Foreshore Scenic** Clause 6.6 Foreshore scenic protection area **Protection Area and** The objectives of this clause are— **Foreshore Scenic** (a) to protect, maintain and improve the scenic amenity of the **Protection Area Map** Georges River foreshore, To amend Clause 6.6 and (b) to protect, maintain and improve significant views of and from the associated Foreshore the Georges River, Scenic Protection Area (c) to protect, maintain and improve the diversity and condition of Map to ensure that the native vegetation and habitats, role of the FSPA focuses (d) to reinforce and improve the dominance of landscape over built on foreshore scenic form, hard surfaces and cut and fill, character. (e) to encourage the recovery of threatened species and their communities, populations and habitats, (f) to enhance existing environmental, cultural and built character values of the foreshore. (a) to protect and strengthen the scenic character of the Georges River foreshore, (b) to protect significant views from the public and private domain to and from the Georges River. (2) This clause applies to land identified as "Foreshore scenic protection area" on the Foreshore Scenic Protection Area Map. In deciding whether to grant development consent for development on land to which this clause applies, the consent authority must be satisfied that the development would facilitate the following (a) the protection of the natural environment, including topography, rock formations, canopy vegetation or other significant vegetation. (b) the avoidance or minimisation of the disturbance and adverse impacts on remnant vegetation communities, habitat and threatened species and populations, the maintenance and enhancement of native vegetation and habitat in parcels of a size, condition and configuration that will facilitate biodiversity protection and native flora and fauna movement through biodiversity corridors, (d) the achievement of no net loss of significant vegetation or (e) the avoidance of clearing steep slopes and facilitation of the stability of the land, the minimisation of the impact on the views and visual environment, including views to and from the Georges River, foreshore reserves, residential areas and public places, (g) the minimisation of the height and bulk of the development by stepping the development to accommodate the fall in the land. (3) Before determining a development application for development on land to which this clause applies, the consent authority is to be satisfied that the development: (a) retains and protects trees and vegetation that contribute to scenic character, (b) retains and protects other natural elements, including topography, waterways and rock formations that contribute to scenic character, (c) ensures built form is integrated with the natural landscape and is not visually prominent to the detriment of scenic character,

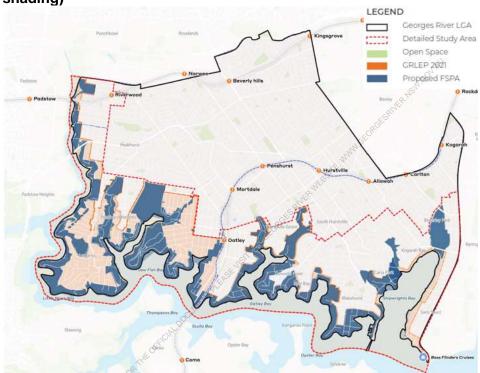
**Item** 

#### Amendment to the GRLEP

- (d) avoids significant adverse impact on views obtained from the public domain, and
- (e) enables reasonable sharing of views from the private domain.

A comparison of the existing FSPA against the proposed FSPA is provided in **Figure 6** below.

Figure 6 – Proposed FSPA (blue shading) vs existing FSPA (orange shading)



#### Item 11 – Amendment to Clause 6.10 Design Excellence

To amend Clause 6.10 to introduce consideration of the visual amenity and visual impacts when viewed from the foreshore and waterway of the Georges River and local character.

Amendments proposed by this PP are shown in red text:

#### Clause 6.10 Design excellence

Insert the following subclauses:

- (5) In considering whether the development exhibits design excellence, the consent authority must have regard to the following matters—
  - (d) how the development addresses the following matters—
    - (xvi) the impact on any local character area,
    - (xvii) for development within the Foreshore Scenic Protection Area, the impact on visual character and amenity of the foreshore area when viewed from the Georges River or foreshore areas.

#### Item 12 – Amendments to Clause 6.12 Landscaped areas in certain residential and conservation zones

To amend Clause 6.12 by:

 Inserting new objectives relating to the LGA-wide protection and improvement of native vegetation, habitats, threatened species Amendments proposed by this PP are shown in red text:

## Clause 6.12 Landscaped areas in certain residential and conservation zones

- (1) The objectives of this clause are as follows—
  - (a) to ensure adequate opportunities exist for the retention or provision of vegetation that contributes to biodiversity and enhances the tree canopy of the Georges River local government area,
  - (b) to minimise urban run-off by maximising permeable areas on the sites of development,
  - (c) to ensure that the visual impact of development is minimised by sufficient and appropriately located landscaping that complements the scale of buildings,

## and the green and vegetated character of the LGA,

- Increasing the minimum landscaped area requirement for dwelling houses and dual occupancies by 5% to 30% and 35% respectively for R2 zoned land located within the existing FSPA, proposed FSPA and the proposed UCAs, and
- Introducing a minimum 20% landscaped area requirement for multi dwelling housing, terraces and manor housing in response to the NSW Government's Low and Mid-Rise Housing proposal.

#### **Amendment to the GRLEP**

- (d) to ensure that the use of surfaces that absorb and retain heat are minimised.
- (e) to protect, maintain and improve the diversity and condition of native vegetation and habitats,
- (f) to encourage the recovery of threatened species and their communities, populations and habitats, and
- (g) to retain and strengthen the existing green and leafy local character of residential areas, including trees in the private domain that contribute to local character and visual amenity,
- (2) This clause applies to land in the following zones—
  - (a) Zone R2 Low Density Residential,
  - (b) Zone R3 Medium Density Residential,
  - (c) Zone R4 High Density Residential,
  - (d) Zone C2 Environmental Conservation.
- (3) Despite subclause (2), this clause does not apply to residential apartment development within the meaning of State Environmental Planning Policy (Housing) 2021.
- (4) Development consent must not be granted to development on land to which the clause applies unless the consent authority is satisfied that the development—
  - (a) allows for the establishment of appropriate plantings—
    - (i) that are of a scale and density commensurate with the height, bulk and scale of the buildings to which the development relates, and
    - (ii) that will maintain and enhance the streetscape and the desired future character of the locality, and
  - (b) maintains privacy between dwellings, and
  - (c) does not adversely impact the health, condition and structure of existing trees, tree canopies and tree root systems on the land or adjacent land, and
  - (d) enables the establishment of indigenous vegetation and habitat for native fauna, and
  - (e) integrates with the existing vegetation to protect existing trees and natural landscape features such as rock outcrops, remnant bushland, habitats and natural watercourses.
- (5) Development consent must not be granted to development on land to which this clause applies unless a percentage of the site area consists of landscaped areas that is at least—
  - (a) for a dwelling house located on land within Area 1 of the FSR Map outside the Foreshore Scenic Protection Area 20% of the site area, or
  - (b) for a dwelling house located on land within Area 7 of the FSR Map the Foreshore Scenic Protection Area 25 30% of the site area, or
  - (c) for a dual occupancy located on land within in Area 1 of the FSR Map outside the Foreshore Scenic Protection Area —25% of the site area, or
  - (d) for a dual occupancy located within Area 7 of the FSR

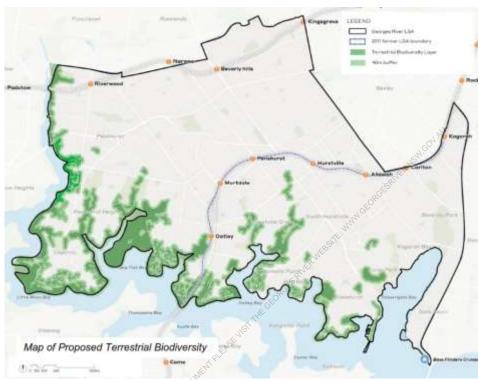
    Map the Foreshore Scenic Protection Area 30 35% of the site area, or
  - (e) for development in Zone R3 Medium Density Residential—20% of the site area, or
  - (f) for development in Zone R4 High Density Residential— 10% of the site area, or

#### **Amendment to the GRLEP Item** for development in Zone C2 Environmental (g)Conservation—70% of the site area, or for multi dwelling housing, terraces and manor houses in (h) the R2 Low Density Residential Zone - 20% of the site If a lot is a battle-axe lot or other lot with an access handle, the (6) area of the access handle and any right of carriageway is not to be included in calculating the site area for the purposes of subclause (5). In this clause-*(7)* Foreshore Scenic Protection Area means land shown on the Foreshore Scenic Protection Area Map. Item 13 - Introduction of Amendments proposed by this Planning Proposal are shown in red text Clause 6.19 Terrestrial below. **Biodiversity and** The drafting of this local provision is based on the drafting of numerous associated mapping other Sydney Metropolitan councils including but not limited to Bayside LEP 2021, Sutherland LEP 2015, Ku-ring-gai LEP 2015 and Pittwater To insert a new local provision in Part 6 LEP 2014. Additional Local New clause: Clause 6.19 Terrestrial Biodiversity Provisions titled The objective of this clause is to protect and enhance terrestrial 1) "Terrestrial Biodiversity" biodiversity by: aimed at protecting areas a) protecting native plants and animals, and of high biodiversity value. b) protecting the ecological processes necessary for their The new provision will be continued existence, and accompanied by a c) encouraging the recovery of native plants and animals. **Terrestrial Biodiversity** This clause applies to land identified as "Terrestrial Biodiversity" 2) and "40m Buffer" on the Terrestrial Biodiversity Map. Map. 3) In deciding whether to grant development consent for development on land to which this clause applies, the consent authority must consider the impact of the development on: the condition, ecological value and significance of native plants and animals on the land, and the importance of the vegetation on the land to the habitat and survival of native animals, and the potential to fragment, disturb or diminish the biodiversity iii) structure, function and composition of the land, and iv) habitat elements providing connectivity on the land, and any opportunity to restore native vegetation 4) Development consent must not be granted for development on land identified as "Terrestrial Biodiversity" to which this clause applies unless the consent authority is satisfied thatthe development is sited, designed and will be managed to avoid any significant adverse environmental impact, or b) if that impact cannot be reasonably avoided by adopting feasible alternatives—the development is sited, designed and will be managed to minimise that impact, or if that impact cannot be minimised—the development will c) be managed to mitigate that impact. The proposed extent of the terrestrial biodiversity mapping (see Figure 7 below) applies to areas of moderate and high local biodiversity values. The mapping overlay also includes a 40m buffer. The purpose of this buffer is to prevent degradation of areas of high terrestrial biodiversity value through management of edge effects, including weed invasion and spread; as well as to encourage strengthening of areas of high terrestrial

biodiversity value through supplementary landscaping.

#### Item Amendment to the GRLEP

## Figure 7 - Map of Proposed Terrestrial Biodiversity (LEP clause applies to both the buffer and the core areas)



The introduction of this local provision has implications for complying development as this approval pathway will no longer be available. Approval for development on land affected by the Terrestrial Biodiversity mapping will need to be sought via the development application pathway. Additionally, where a property is affected by mapping, consideration of a number of performance-based matters as part of the DA process is triggered. These matters are aimed at protecting and enhancing biodiversity values and will require the development to demonstrate alignment with the "avoid, minimise or mitigate" approach to environmental impact.

#### Item 14 – Introduction of Clause 6.20 Unique Character Area and associated mapping

To insert a new local provision in Part 6
Additional Local Provisions titled "Unique Character Area" to provide statutory protection to the proposed UCAs. The new local provision will be accompanied by a Unique Character Area Map.

Amendments proposed by this Planning Proposal are shown in red text below.

The drafting of this local provision is based on the draft model clause for the Standard Instrument LEP prepared by the then DPIE in 2021. However, references to the published Local Character Areas Statement have since been removed from the DPHI's website and are no longer accessible.

New clause: Clause 6.20 Unique Character Area

- 1) The objectives of this clause are as follows
  - a) to identify local character areas,
  - b) to promote the desired future character of unique character areas.
- 2) Development consent must not be granted to development on land in a unique character area unless the consent authority has taken into account the desired future character for the land.
- 4) In this clause unique character area means land identified as "unique character area" on the Unique Character Area Map.

The proposed extent of the UCA mapping (see **Figure 8** below) is comprised of the following character typologies in accordance the recommendations of the Foreshore Study:

**Item** 

#### Amendment to the GRLEP

- River Edge Naturalistic (applies to private land)
- River Edge Semi Naturalistic (applies to private land)
- Rivers Edge Contemporary (applies to private land)
- Garden Suburban Naturalistic (applies to private land)
- Bush Suburban (applies to private land)
- Public Open Space Naturalistic (applies to public reserves)
- Public Open Space Semi Naturalistic (applies to public reserves) It should be noted that the UCAs includes areas located within the proposed FSPA due to the homogenous local character within these localities:
  - River Edge Naturalistic (applies to private land)
  - River Edge Semi Naturalistic (applies to private land)
  - Public Open Space Naturalistic (applies to public reserves)
  - Public Open Space Semi Naturalistic (applies to public reserves)

Development applications affected by this local provision will need to consider and demonstrate consistency with the desired future character of the applicable UCA.

Additional guidance for the UCA, including desired future character statements and specific typology-based design controls will continue to be inserted into the GRDCP 2021. Attachment 11 contains the character statements for each of the UCA.

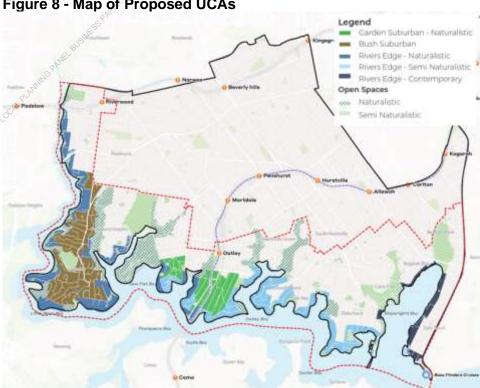


Figure 8 - Map of Proposed UCAs

Item 15 - Exclusion from Complying Development

Council resolved at its meeting held 25 March 2024 to request the DPHI to exclude the application of the Low Rise Housing Diversity Code from the proposed FSPA and proposed UCA to ensure dual occupancies, manor

Item	Amendment to the GRLEP
under the Low Rise	houses, multi dwelling housing and terraces are only permitted through the
Housing Diversity Code	DA process.
Exclude the application of	The area that Council is seeking exclusion from the Code is comprised of
the Low Rise Housing	all areas within the UCA mapping above in Figure 8.
Diversity Code from the	
proposed FSPA and	
proposed UCAs to ensure	
dual occupancies, manor	
houses, multi dwelling	
housing and terraces are	
only permitted through the	
DA process.	, M.E.O.Y.

#### ASSESSMENT OF THE PLANNING PROPOSAL

The following **Tables 3 to 7** provide a detailed assessment and justification of the strategic 42. and site-specific merit of the proposed housekeeping amendments to determine whether the PP should be supported. The Tables contain the 12 questions from the DPHI's Local Environmental Plan Making Guideline dated August 2023 which outlines the matters for consideration when describing, evaluating and justifying a proposal.

Table 3 – Need for the planning proposal		
Question	Considerations	
1. Is the planning proposal a result of an endorsed LSPS, strategic study or report?	The Planning Proposal is the result of the findings and recommendations of the Foreshore Study and Biodiversity Study. The draft planning controls have been developed by Ethos Urban with input from Total Earth Care for the purpose of implementing the findings and recommendations of the Biodiversity Study and Foreshore Study, and have been prepared to respond to the need for balance between enabling development and protecting the environment.  In developing the planning controls, the following factors were considered:  Georges River Council is one of the few councils in Sydney without a dedicated biodiversity control in its LEP to protect local biodiversity when new development occurs.  The existing FSPA currently covers a large portion of inland area and many properties within the FSPA cannot be seen from the Georges River or have views of the River but are still required to comply with the FSPA control of respecting and enhancing the scenic qualities of the River.  The Studies found that scenic character is not the only character worthy of additional protection. Some areas have strong naturalistic qualities, created by the presence of canopy trees and planting in the private domain, even though these areas cannot be seen from the River. If not well managed, new developments can threaten the green and vegetated qualities of these areas.  Changes to existing planning controls are needed to address the issues of lack of clarity, overdevelopment and overprotection.  The proposed changes to the planning controls focus on creating the most appropriate controls for the three (3) values of biodiversity, unique local character and foreshore scenic character.	

0	· · · · · · · · · · · · · · · · · · ·	
Qı	estion	Considerations
		The PP is also the result of a request from the then DPIE. On 23 June 2021, a letter of approval was issued by the then DPIE for the Local Housing Strategy (refer Attachment 1). The approval is subject to Council addressing a set of requirements. Specifically, requirement Condition No. 15 requires Council to submit a PP in 2022 to the then DPE which will amend the GRLEP 2021 in accordance with the recommendations of the Foreshore Study:  Subject to completing appropriate studies, including the Biodiversity Study, Council is to bring forward a Planning Proposal in 2022 to implement Council's Foreshore Scenic Character Review. The Planning Proposal is to be supported by further evidence, including data on the number of affected lots and potential yield, to assess the potential benefits and of the proposed amendments to minimum subdivision lot sizes and changes to the Foreshore Protection Area.  The PP is also the result of a recommendation from the LPP dated 25 and 26 June 2020 in its consideration of the GRLEP 2021. The LPP recommended:  that Council as part of the preparation of the draft Local Environmental Plan in 2021/2022, further define the role, mapped extent and zoning of the FSPA, in both the former Hurstville and Kogarah Local Government Areas, having regard to those properties and ridge lines visible to and from the Georges River and its tributaries, and associated environmental protection applying to those areas in order to better reflect the objectives of Clause 6.7 of the Georges River Local Environmental Plan 2020. This may include the consideration of additional environmental protection zones or modifications of the FSPA.
2.	Is the planning proposal the best means of achieving the	Yes, the PP is the best and only means of addressing the recommendations of the <i>Biodiversity Study</i> and <i>Foreshore Study</i> .
	objectives or intended outcomes, or is there a better way?	The PP will be supported by amendments to the Georges River DCP 2021.
	_0,	

Table 4 - Relationship to the strategic planning framework

Question Considerations

3. Will the planning proposal give effect to the objectives and actions of the applicable regional or district plan or strategy (including any exhibited draft plans or strategies)? Yes. The PP gives effect to the following objectives within the *Greater Sydney Region Plan – A Metropolis of Three Cities*:

- Objective 27: Biodiversity is protected, urban bushland and remnant vegetation is enhanced. The PP gives effect to this objective by seeking to amend the GRLEP 2021 to include a provision in Part 6 Additional Local Provisions titled "Terrestrial Biodiversity" aimed at protecting areas of high biodiversity value. The provision will be accompanied by a Terrestrial Biodiversity Map. The local provision and map are the result of the Biodiversity Study and the further work by Ethos in the Review of Environmental Planning Provisions for Biodiversity Study recorded 8 threatened fauna species, one threatened flora species and one threatened flora population.
- Objective 28: Scenic and cultural landscapes are protected. The PP gives effect to this objective by seeking to:
  - update Clause 6.6 Foreshore scenic protection area and the Foreshore Scenic Protection Area Map of the GRLEP 2021 to ensure that the role of the FSPA focuses on foreshore scenic character.
  - o introduce a new local character planning provision and mapping overlay in the LEP to provide statutory protection to the proposed UCAs.
- Objective 30: Urban tree canopy cover is increased. The PP gives effect by seeking to amend Clause 6.12 Landscaped areas in certain residential and conservation zones of the GRLEP by:
  - Inserting new objectives to:
    - Protect, maintain and improve the diversity and condition of native vegetation and habitats across the LGA,
    - Encourage the recovery of threatened species and their communities, populations and habitats across the LGA,
    - Retain and strengthen the green and leafy character of the LGA, including trees in the private domain that contribute to local character and visual amenity,
  - Increasing the minimum landscaped area requirement for dwelling houses and dual occupancies by 5% to 30% and 35% respectively for low density land located within the existing FSPA, proposed FSPA and the proposed UCAs, and
  - Introducing a minimum 20% landscaped area requirement for multi dwelling housing, terraces and manor houses in response to the NSW

Question	Considerations
	Government's Low and Mid-Rise Housing Reform.  The PP also gives effect to the planning priorities of the South District Plan:
	<ul> <li>Planning Priority S14 - Protecting and enhancing bushland, biodiversity and scenic and cultural landscapes and better managing rural areas. The PP gives effect by introducing a new terrestrial biodiversity planning provision and mapping overlay in the LEP to preserve and protect areas of moderate and high biodiversity values.</li> </ul>
	<ul> <li>Planning Priority S15 - Increasing urban tree canopy cover and delivering Green Grid connections. The PP gives effect by amending Clause 6.12 Landscaped areas in certain residential and conservation zones to increase the minimum landscaped area requirement within the existing FSPA, the proposed FSPA, and UCAs, as well as requiring a minimum landscaped area for manor houses, terraces and multi dwelling housing in the R2 zones in response to the NSW Government's Low and Mid-rise Housing proposal. This will ensure that private land provides new vegetation and retains and strengthens the green and leafy character of the LGA, including trees in the private domain that contribute to local character and visual amenity.</li> </ul>
4. Is the planning proposal consistent with a council LSPS that has been endorsed by the Planning	Yes. The PP is consistent with the endorsed Georges River Local Strategic Planning Statement 2040 (LSPS 2040), specifically the following planning priorities:
Secretary or GSC, or another endorsed local strategy or strategic plan?	<ul> <li>Planning Priority P5 – The community is involved in planning our future: The existing FSPA is valued by the residents for its 'green and leafy' local character. Council has worked with the community to develop the controls through the preparation of the Biodiversity and Foreshore Studies, community webinars and workshops and the pre-exhibition community consultation that went for 26 weeks. This work with the community culminated in the report to Council's Environment and Planning Committee on 11 March 2024 (Attachment 8) which was adopted by Council on 25 March 2024 (Attachment 9).</li> </ul>
	<ul> <li>Planning Priority 7. Residential suburbs will be protected and retained unless identified as areas of change or investigation A42. Identify the key characteristics of each suburb to be protected and/or retained and incorporate into Council's DCP 2020. The PP gives effect to this planning priority and action by proposing a new local character planning provision and mapping overlay to provide statutory protection to the special character areas identified in the work by Ethos Urban.</li> </ul>

#### Question **Considerations** Planning Priority P10. Homes are supported by safe, accessible, green, clean, creative and diverse facilities, services and spaces. The PP is consistent with this priority by amending the current Clause 6.12 Landscaped areas in certain residential and conservation zones to ensure that all low density development (including areas removed from the existing FSPA) will be given the opportunity to increase the presence of biodiversity through the protection of existing vegetation and the provision of new planting. Planning Priority P16. Our waterways are healthy and publicly accessible: A83. Review development controls in the foreshore area to protect the Georges River from inappropriate development in Council's LEP 2020 and DCP 2020. A84. Expand the Foreshore Scenic Protection Area across the LGA through Council's LEP 2020: The PP gives effect to this planning priority by amending the existing FSPA planning provision and mapped extent in the LEP to ensure the role of the FSPA focuses on foreshore scenic character. Planning Priority P17. Tree canopy, bushland, landscaped settings and biodiversity are protected, enhanced and promoted. The PP is consistent with this priority by amending the current Clause 6.12 Landscaped areas in certain residential and conservation zones to ensure that all low density development (including areas removed from the existing FSPA) will be given the opportunity to increase the presence of biodiversity through the protection of existing vegetation and the provision of new planting. The PP gives effect to this priority by introducing a new terrestrial biodiversity planning provision and mapping overlay in the LEP to preserve and protect areas of moderate and high biodiversity values. Planning Priority P19. Everyone has access to quality, clean, useable, passive and active open and green spaces and recreation places. The PP gives effect by amending Clause 6.12 Landscaped areas in certain residential and conservation zones to increase the minimum landscaped area requirement within the existing FSPA, proposed FSPA and UCAs, as well as requiring a minimum landscaped area for manor houses, terraces, and multi dwelling housing in the R2 Zones which will ensure that private land provides new vegetation and retains and strengthens the green and leafy character of the LGA, including trees in the private domain that contribute to local character and visual amenity. 5. Is the planning proposal There are no other applicable State and regional studies or consistent with any other strategies. applicable State and regional studies or strategies?

Question	Cor	nsiderations
6. Is the planning proposal	The PP is consistent with the following SEPPs:	
consistent with applicable SEPPs?	SEPP State Environmental Planning Policy (Biodiversity and Conservation) 2021	Comment on consistency The PP is not inconsistent with the SEPP. The PP seeks to introduce a new terrestrial biodiversity planning provision and mapping overlay in the LEP to preserve and protect areas of moderate and high local biodiversity values. The proposed controls do not conflict or seek to compete with the provisions of this SEPP.
	State Environmental Planning Policy (Exempt and Complying Development Codes) 2008	The PP is not inconsistent with the SEPP. Council is however requesting the DPHI as part of this PP to exclude the application of the Low-Rise Housing Diversity Code from the proposed FSPA and proposed UCAs to ensure dual occupancies, manor houses, multi dwelling housing and terraces are only permitted through the Development Application process.
LHHING PERSON	State Environmental Planning Policy (Housing) 2021	The PP is not inconsistent with the SEPP as a range and density of residential accommodation is still permitted in the land covered by the PP.
Ne Stiff Bartillo Copy of the Egode's Anyth Local Planting Park	State Environmental Planning Policy (Industry and Employment) 2021 State Environmental Planning Policy (Planning Systems)	The SEPP does not affect employment and industrial lands.  The PP is not inconsistent with the SEPP as it does not affect state infrastructure.
the set the transfer of the second se	2021 State Environmental Planning Policy (Precincts—Central River City) 2021	The PP is not inconsistent with the SEPP. The site is not the subject of a Precinct identified by the SEPP.
	State Environmental Planning Policy (Primary Production) 2021	The PP is not inconsistent with the SEPP as the PP does not impact on primary production.
	State Environmental Planning Policy (Resilience and Hazards) 2021	The PP does not amend the coastal provisions contained in the SEPP; therefore the PP is consistent with the SEPP.

Question	Considerations	
	State Environmental Planning Policy (Resources and Energy 2021	The PP is not inconsistent with the SEPP. The PP does not contain any planning provisions relating to development of mineral, petroleum and extractive material resources, etc.
	State Environmental Planning Policy (Sustainable Buildings) 2022	The PP is not inconsistent with the SEPP. The PP does propose two additional provisions in whether or not a development exhibits design excellence — impact of local character and impact of visual character and amenity of the foreshore area.
	State Environmental Planning Policy (Transport and Infrastructure) 2021	The PP is not inconsistent with the SEPP as the PP does not impact on the effective delivery of infrastructure across the State.
7. Is the planning proposal consistent with applicable	The PP is consistent with as follows:	the applicable Ministerial Directions
Ministerial Directions (section 9.1 Directions) or key government priority	Ministerial Direction Comment  1 Planning Systems	
RELOSE HERMING PART	1.1 Implementation of Regional Plans	Consistent – The PP is consistent with:  • A Metropolis of Three Cities – Greater Sydney Region Plan – see previous discussion on Question 3.  • South District Plan – see previous discussion on Question 3.
NS S THE RAINTED COPY OF THE EFROCES STUTEL LOCKED HE HANDING PROPERTY.	1.2 Development of Aboriginal Land Council land	Consistent – The PP does not affect land shown on the Land Application Map of State Environmental Planning Policy (Planning Systems) 2021.
HE E THE PRINT	1.3 Approval and Referral Requirements	Consistent – The PP does not seek to make any additional provisions that require the concurrence, consultation or referral of development applications to a Minister or public authority.
	1.4 Site Specific Provisions	Consistent – The PP does seek to add an Additional Permitted Use for certain land however the use does not impose any development standards or requirements in addition to those already contained in the principal environmental

Question	C	Considerations
		planning instrument being
		amended.
	1.4A Exclusions of	Consistent - This PP does not
	Development	propose to introduce or alter an
	Standards from	existing exclusion to Clause 4.6
	Variation	of a Standard Instrument LEP
		or an equivalent provision of
		any other environmental
		planning instrument.
	1 Planning Systems -	
		- 1000 D0000
	1.5 Parramatta Road	This Direction does not apply to
	Corridor Urban	the LGA.
	Transformation	GEORE .
	Strategy	nerth s
	1.6 Implementation	This Direction does not apply to
	of North West	the LGA.
	<b>Priority Growth Area</b>	E RIVIE .
	Land Use and	2. Ets
	Infrastructure	refe,
	Implementation Plan	EIT THE
	1.7 Implementation	This Direction does not apply to
	of Greater	the LGA.
	Parramatta Priority	
	Growth Area Interim	
	Land Use and	
	Infrastructure	
	Implementation Plan	
	1.8 Implementation	This Direction does not apply to
	of Wilton Priority	the LGA.
	Growth Area Interim	
	Land Use and	
"Feb.	Infrastructure	
ol Rufe.	Implementation Plan	
S.P.L.	1.9 Implementation	This Direction does not apply to
WELL TO THE PARTY OF THE PARTY	of Glenfield to	the LGA.
LES PAT	Macarthur Urban	
EROO'	Renewal Corridor	
HE & THE BRINTED COPY OF THE OF ROCKE STURE LOCAL PLEASURE OF THE	1.10 Implementation	This Direction does not apply to
RT-O'S	of the Western	the LGA.
	Sydney Aerotropolis	
R. R. L.	Plan	
STHE	1.11 Implementation	This Direction does not apply to
HE	of Bayside West	the LGA.
	Precincts 2036 Plan	
	1.12 Implementation	This Direction does not apply to
	of Planning	the LGA.
	Principles for the	
	Cooks Cove	
	Precinct	
	1.13 Implementation	This Direction does not apply to
	of St Leonards and	the LGA.
	Crows Nest 2036	
	Plan	
	1 . 1411	

Question	C	Considerations
	1.14 Implementation of Greater Macarthur 2040	This Direction does not apply to the LGA.
	1.15 Implementation of the Pyrmont Peninsula Place	This Direction does not apply to the LGA.
	Strategy 1.16 North West Rail Link Corridor Strategy	This Direction does not apply to the LGA.
	1.17 Implementation of the Bays West Place Strategy	This Direction does not apply to the LGA.
	1.18 Implementation of the Macquarie Park Innovation Precinct	This Direction does not apply to the LGA.
	1.19 Implementation of the Westmead Place Strategy	This Direction does not apply to the LGA.
	1.20 Implementation of the Camellia-Rosehill Place Strategy	This Direction does not apply to the LGA.
	1.21 Implementation of the South West Growth Area Structure Plan	This Direction does not apply to the LGA.
	1.22 Implementation of the Cherrybrook Station Place Strategy	This Direction does not apply to the LGA.
ARIPER'	2 Design and Place	
Rinks Joch L.	3 Biodiversity and Co	
Ne Stiff Bartillo Copy of the Electric Standard Coal Plansing Copy	3.1 Conservation Zones	Consistent – The PP does not affect land within a conservation zone or land otherwise identified for environment conservation/
, HS & THE PROTE		protection purposes in a LEP. The PP does introduce a new terrestrial biodiversity planning provision and mapping overlay in the LEP to preserve and protect areas of moderate and high biodiversity values.
	3.2 Heritage Conservation	high biodiversity values.  Consistent – The PP does not seek to amend the heritage conservation provisions.
	3.3 Sydney Drinking Water Catchments	NA – The PP affects the Georges River LGA which the Direction does not apply to.

Question		Considerations
	3.4 Application of C2 and C3 Zones and Environmental Overlays in Far North Coast LEPs	This Direction does not apply to the LGA.
	3.5 Recreation Vehicle Areas	Consistent – The PP does not enable land to be developed for the purpose of a recreation vehicle area (within the meaning of the Recreation Vehicles Act 1983).
	3.6 Strategic Conservation Planning	The PP is consistent as it seeks to protect biodiversity by a new biodiversity provisions and map.
	3.7 Public Bushland	Consistent – The PP does not propose any changes to existing controls protecting bushland in urban areas. The PP does introduce a new terrestrial biodiversity planning provision and mapping overlay in the LEP to preserve and protect areas of moderate and high biodiversity values which
	3.8 Willandra Lakes	includes bushland areas.  This Direction does not apply to
	Region	the LGA.
Republic Parties	3.9 Sydney Harbour Foreshores and Waterways Area	NA – The PP does not affect land within the Foreshores and Waterways Area as defined in the State Environmental Planning Policy (Biodiversity and Conservation) 2021.
NESS THE PRINTED COPY OF THE ERROLES RUPER LCCAL PLANMIC PARM	3.10 Water Catchment Protection	N/A – The PP does not propose any changes to controls that would impact on water catchments.
of the Contract of the Contrac	4 Resilience and Haza	
S. The Routin Cort	4.1 Flooding	Consistent – The PP does not propose any changes to controls relating to flooding provisions.
'HE'	4.2 Coastal Management	Consistent – The PP affects land within the Coastal Zone however it does not propose an intensification of uses permitted. The PP does not propose any changes relating to coastal management.
	4.3 Planning for Bushfire Protection	Consistent – The PP does not result in controls that place development in hazardous areas. It does not change any existing provisions relating to bushfire prone land.

Question		Considerations
	A A Daniel Bad	Consistent Ti DD
	4.4 Remediation of Contaminated Land	Consistent – The PP does not
	Contaminated Land	affect any known contaminated land.
	4.5 Acid Sulfate	Consistent – The PP does not
	Soils	seek to introduce or change
		provisions relating to Acid
		Sulfate Soils.
	4.6 Mine Subsidence	Consistent – The PP does not
	and Unstable Land	permit development on land
		that:
		(a) is within a mine subsidence district, or
		(b) has been identified as
		unstable in a study, strategy or
		other assessment undertaken:
		(i) by or on behalf of the
		relevant planning authority, or
		(ii) on behalf of a public
		authority and provided to the
	5 Transport and Infras	relevant planning authority.
	5.1 Integrating Land	Consistent – The PP proposes
	Use and Transport	minor alterations to provisions
	Jule	relating to urban land, however,
	1700cc	is consistent with <i>Improving</i>
	SEFF CITY.	Transport Choice – Guidelines
	2 THE	for planning and development
	(\$\frac{1}{2}\)	(DUAP 2001), and The Right Place for Business and
	ES PART	Services – Planning Policy
	SEMES	(DUAP 2001).
CREEK!	5.2 Reserving Land	Consistent – The PP does not
HAPOT	for Public Purposes	propose to make any changes
P. R. R.		to land reservations.
a Joseph	5.3 Development	NA – The PP does not create,
S RWE	Near Regulated Airports and	alter or remove a zone or a provision relating to land near a
i kog	Defence Airfields	regulated airport which includes
, Kith Gar	20101100 / (11110100	a Defence airfield.
He S IH Bahild Copy of the disposite State of the State o	5.4 Shooting	NA – The PP does not seek to
	Ranges	affect, create, alter or remove a
W SALE		zone or a provision relating to
SETT		land adjacent to and/ or
K <sup>**</sup>		adjoining an existing shooting range.
	6 Housing	range.
		Consistent – The PP does not
	6.1 Residential Zones	alter permissible uses on
		residential land. The PP does
		seek to minimise the impact of
		residential development on the
		environment by reducing the
		permissible FSR by 0.05 and increasing the required
		landscaped area by 5%.
	<u>l</u>	idinasoaped area by 570.

Question		Considerations
	6.2 Caravan Parks and Manufactured Home Estates	Consistent – The PP does not propose to permit development for the purposes of a caravan park or manufactured home estate.
	7. Industry and Emplo	
	7.1 Business and Industrial Zones	Consistent – The PP does not propose to make any changes to business and industrial zones.
	7.2 Reduction in non-hosted short-term rental accommodation period	NA – The PP does not cover the Byron Shire Council area or identify or reduce the number of days that non-hosted short- term rental accommodation may be carried out within the LGA.
	7.3 Commercial and Retail Development along the Pacific Highway, North Coast	This Direction does not apply to the LGA.
	8 Resources and Ene	
	8.1 Mining, Petroleum Production and	NA – The PP does not have the effect of:  (a) prohibiting the mining of
The self-state of the second o	Extractive Industries	coal or other minerals, production of petroleum, or winning or obtaining of extractive materials, or (b) restricting the potential development of resources of coal, other minerals, petroleum or extractive materials which are of State or regional significance by permitting a land use that is likely to be incompatible with such development.
CORT	9 Primary Production	NIA The DD does not offer
Est Ith Ranker	9.1 Rural Zones	NA – The PP does not affect any land within an existing or proposed rural zone.
, iii	9.2 Rural Lands	This Direction does not apply to the LGA.
	9.3 Oyster Aquaculture	NA – The PP does not propose a change in land use which could impact on a Priority Oyster Aquaculture Area.
	9.4 Farmland of State and Regional Significance on the NSW Far North Coast	This Direction does not apply to the LGA.
	Key Government Prior	ities:

# The PP is not inconsistent with key government priorities. The PP does not alter permissible uses on residential land. The PP does seek to minimise the impact of residential development on the environment by reducing the permissible FSR within the areas of the LGA that have high biodiversity and character and increasing the required landscaped area. By increasing the subdivision allotment size for areas within the existing FSPA, proposed FSPA and UCAs there will be a loss of 190 dwellings. Council has a concurrent PP (PP2024/0004 – Additional and Diverse Housing) underway that will create capacity for an additional 8,245 dwellings. PP2024/0004 is the subject of a report to the Local Planning Panel.

Table 5 - Environmental, social and economic impact

#### Question

#### **Considerations**

8. Is there any likelihood that critical habitat or threatened species, populations or ecological communities, or their habitats, will be adversely affected because of the proposal?

The PP seeks to include a provision in Part 6 Additional Local Provisions titled "Terrestrial Biodiversity" aimed at protecting areas of high biodiversity value. The provision is supported by a Terrestrial Biodiversity Map. The local provision and map are the result of the *Biodiversity Study* and the further work by Ethos in the Review of Environmental Planning Provisions for Biodiversity in Georges River LGA (Attachment 6).

The key findings of the *Biodiversity Study* have been summarised as follows, according to fauna and flora species.

#### Fauna

- Eight threatened fauna species were recorded, including two species previously unrecorded in the LGA. Species are listed as follows:
  - i. Grey-headed flying fox (Pteropus poliocephalus);
  - ii. Powerful Owl (Ninox strenua);
  - iii. White-Bellied Sea Eagle (Haliaeetus leucogaster);
  - iv. Eastern Coastal Free-tailed Bat (Micronomus norfolkensis);
  - v. Little Bent-winged Bat (Miniopterus australis);
  - vi. Large Bent-winged Bat (Miniopterus orianae oceanensis):
  - vii. Southern Myotis (Myotis macropus); and the
  - viii. Greater Broad-nosed Bat (Scoteanax rueppellii).
- The abundance and diversity of honeyeaters (Family: Meliphagidae), other than the Noisy Miners (Manorina melanocephala), was low. The abundance and diversity of small scrub-dependant birds (i.e. wrens, thornbills, and robins) were low. This may be influenced by the limited shrub-layer in the dominate vegetation communities (i.e. Coastal Enriched Sandstone Dry Forest) and/ or the pressure from Noisy Miners (Manorina melanocephala). The abundance and diversity of shorebird species (i.e. snipes, curlews) was lower than expected.
- Few predatory bird species (i.e. raptors and owls) were recorded, as such it is likely there are few roosting in the

#### Question **Considerations** LGA. However, they may utilise the area as foraging Indications of the presence of gliders (likely the Sugar Glider (Petaurus brevicep) were recorded at several sites. There are previously only two records (in 2014 and 2018) of the species in the LGA. Flora The survey recorded one threatened flora species and one threatened flora population, being the Magenta Lilly Pilly (Syzygium paniculatum) and Gosford Wattle (Acacia prominens), respectively and a number of Threatened Ecological Communities, being: Coastal Saltmarsh, Freshwater Wetlands; Littoral Rainforest, Swamp Oak Floodplain Forest; Swamp Sclerophyll Forest on Coastal Floodplains; and Sydney Turpentine Ironbark Forest. The Study found that the Coastal Enriched Sandstone Dry Forest is the most prevalent native vegetation community in the LGA. Flora details are further outlined as follows: Most of the vegetation remaining in the LGA is on sandstone geology around the foreshore areas. There is little shale influenced vegetation remaining as areas with this geology are mostly developed urban areas on the plateaus of headlands and the northern section of the LGA. As such, the few patches of shale influenced communities remaining are of conservations significance (i.e. Coastal Shale-Sandstone Forest at Oatley Point Reserve and Sydney Turpentine Ironbark Forest at Myles Dunphy Reserve, Quarry Reserve and Black Forest Reserve). All patches of Estuarine Swamp Oak Forest were highly impacted by weeds with dominance of Tradescantia fluminensis (Wandering Jew) and/or Asparagus spp. (Asparagus fern) in the understory. The larger patches of vegetation are typically in better condition. This is likely due to having higher resilience and less pressures (i.e. weed invasion, predation by exotic fauna, edge effects). The extent of most mangrove communities has expanded in the past 50 years. This is likely due to sedimentation from development and climate change impacts. Numerous individuals of the endangered population Acacia prominens (Gosford Wattle) were recorded. Due to the locations of many of these plants, it is likely many have been planted. The retention of vegetation, particularly mature trees (i.e. with large canopies and hollows), in street corridors and on private property is important in supporting connectivity between larger patches. Overall, there is generally greater biodiversity in the south western suburbs of the LGA and less in the northern more urbanised suburbs. This is predominantly due to historical urbanisation and fewer bushland areas in the north.

Question	Considerations
9. Are there any other likely environmental effects of the planning proposal and how are they proposed to be managed?	No other environmental impacts are anticipated other than positive environmental effects as a result of the proposed changes to increase landscaped area requirements; reduce FSR for land in the existing FSPA, proposed FSPA and proposed UCAs; increase the lot size requirements for areas proposed to be added to the proposed FSPA and UCAs; and the new clauses for local character and biodiversity.
10. Has the planning proposal adequately addressed any social and economic effects?	<ul> <li>Yes, the PP is likely to have positive social and economic effects as:</li> <li>Green infrastructure will be enhanced,</li> <li>There will be stronger protection of the existing 'green and leafy' character of low density residential areas in the Foreshore Study Area, larger footprint of new developments,</li> <li>Community concerns relating to the loss of landscaping through new development, which is perceived by the community as a form of overdevelopment and an increase in density, will be addressed.</li> <li>The protection of existing trees contributes to the mitigation of economic losses due to extreme climate events as existing trees are protected and are able to continue to sequester CO2 and thereby reduce overall carbon emissions.</li> </ul>

Table 6 - Infrastructure (Local, State and Commonwealth)

Question	Considerations
11. Is there adequate public infrastructure for the planning proposal?	The PP does not create additional requirements for public infrastructure, as the PP does not seek to increase the number of dwellings permitted within the GRLEP. This PP will result in the loss of development potential for 190 dwellings due to the increase in minimum lot size requirements for dual occupancies.
or The Brokes and Religion to the Control of the Co	However, Council has a concurrent PP (PP2024/0004 – Additional and Diverse Housing) underway that will create capacity for an additional 8,245 dwellings and the infrastructure impacts will be separately addressed by PP2024/0004.

**Table 7 - State and Commonwealth interests** 

Question	Considerations	
12. What are the views of state and federal public authorities and government agencies consulted in order to inform the Gateway Determination?	To date Council has not consulted any government agencies to inform the PP. Council will seek the views of State and Federal public authorities and government agencies in accordance with the Gateway Determination.	

#### **SUMMARY OF ASSESSMENT / CONCLUSION**

43. In summary, the PP seeks to amend the GRLEP to implement the recommendations of the *Biodiversity Study* and *Foreshore Study* in accordance with the approval conditions of the *Local Housing Strategy*.

- 44. The PP meets both the strategic and site-specific merit tests that are outlined in the *Local Environmental Plan Making Guideline* dated August 2023.
- 45. In terms of Strategic Merit, the PP:
  - (a) Gives effect to the following objectives within the Greater Sydney Region Plan A Metropolis of Three Cities:
    - (i) Objective 27: Biodiversity is protected, urban bushland and remnant vegetation is enhanced.
    - (ii) Objective 28: Scenic and cultural landscapes are protected.
    - (iii) Objective 30: Urban tree canopy cover is increased.
  - (b) Gives effect to the planning priorities of the South District Plan:
    - (i) Planning Priority S14 Protecting and enhancing bushland, biodiversity and scenic and cultural landscapes and better managing rural areas.
    - (ii) Planning Priority S15 Increasing urban tree canopy cover and delivering Green Grid connections.
  - (c) Is consistent with the endorsed *Georges River Local Strategic Planning Statement* 2040 (LSPS 2040), specifically the following planning priorities:
    - (i) Planning Priority P5 The community is involved in planning our future.
    - (ii) Planning Priority P7 Residential suburbs will be protected and retained unless identified as areas of change or investigation and A42. Identify the key characteristics of each suburb to be protected and/or retained and incorporate into Council's DCP 2020.
    - (iii) Planning Priority P10. Homes are supported by safe, accessible, green, clean, creative and diverse facilities, services and spaces.
    - (iv) Planning Priority P16. Our waterways are healthy and publicly accessible, A83. Review development controls in the foreshore area to protect the Georges River from inappropriate development in Council's LEP 2020 and DCP 2020, and A84. Expand the Foreshore Scenic Protection Area across the LGA through Council's LEP 2020.
    - (v) Planning Priority P17. Tree canopy, bushland, landscaped settings and biodiversity are protected, enhanced and promoted.
    - (vi) Planning Priority P19. Everyone has access to quality, clean, useable, passive and active open and green spaces and recreation places.
- 46. In terms of Site-Specific merit, the PP:
  - (a) Seeks to include a provision in Part 6 Additional Local Provisions entitled "Terrestrial Biodiversity" aimed at protecting areas of high biodiversity value. The provision is supported by a Terrestrial Biodiversity Map. The local provision and map are the result of the Biodiversity Study and the further work by Ethos in the Review of Environmental Planning Provisions for Biodiversity in Georges River LGA.
  - (b) Will have a positive environmental effect as a result of the proposed changes to Clause 6.12 Landscaped areas in certain residential and environment protection zones, the reduction of FSR for land in the FSPA and the new clauses for local character and biodiversity.
  - (c) Will have positive social and economic effects as:
    - (i) Green infrastructure will be enhanced.
    - (ii) There will be stronger protection of the existing 'green and leafy' character of low density residential areas in the Foreshore Study Area,
    - (iii) Community concerns relating to the loss of landscaping through new development, which is perceived by the community as a form of overdevelopment and an increase in density, will be addressed, and

(iv) The protection of existing trees contributes to the mitigation of economic losses due to extreme climate events as existing trees are protected and are able to continue to sequester CO2 and thereby reduce overall carbon emissions.

#### **COMMUNITY CONSULTATION**

- 47. Should the PP be supported, it will be forwarded to the delegate of the Minister for Planning and Public Spaces requesting a Gateway Determination.
- 48. If a Gateway Determination is issued, it is intended to exhibit the PP for a minimum period of 28 days as specified in the Gateway Determination.
- 49. It is intended to make the PP available for viewing at:
  - (a) Council's Your Say website;
  - (b) Georges River Civic Centre, MacMahon Street, Hurstville, between 8.30am and 5.00pm, Monday to Friday;
  - (c) Clive James (Kogarah) Library and Service Centre, during library hours; and
  - (d) Hurstville Library, during library hours.
- 50. Consultation will also be undertaken with any relevant public authorities / organisations as conditioned by the Gateway Determination.
- 51. The project timeframe will depend on the Gateway Determination date and the required public exhibition period. The indicative project timeline is set out in **Table 8** below.

Table 8 - Indicative Project Timeline

rable 6 – indicative Project rimenne	
Task	Anticipated Timeframe
Prepare Biodiversity and Character Planning Proposal	March to May 2024
Referral to LPP in accordance with \$9.1 Ministerial	June 2024
Directions	
Report to Council on Planning Proposal seeking	July 2024
endorsement to forward Planning Proposal for a Gateway	
Determination	
Planning Proposal to be forwarded to the DPHI for a	July 2024
Gateway Determination	
Anticipated commencement date (date of Gateway	September 2024
Determination)	
Timeframe for public exhibition (including both government	October-November 2024
agency and community consultation as required by	
Gateway Determination)	
Timeframe for consideration of submissions	December 2024
Report to Council on community consultation and	February 2025
finalisation	
Submission to the Department to finalise the Biodiversity	February 2025
and Character Planning Proposal as an amendment to the	
GRLEP 2021	

#### **Amendments to Georges River DCP 2021**

- Amendments to the GRDCP will also be prepared to support the proposed amendments 52. to GRLEP. This will be the subject of a separate process which is anticipated to be reported to council following the receipt of a Gateway Determination from the DPHI.
- 53. The amendments to the GRDCP will include:
  - Replacing the existing Green Web control with a series of Green Corridors (see Figure 9 below) across the LGA to protect existing habitat corridors and facilitate more opportunities for creating a corridor where there is little existing vegetation,
  - Introducing supporting biodiversity controls, including a list of preferred plant species, (b)
  - Introducing detailed character statements and tailored provisions to ensure new (c) developments will have the desired characteristics of the respective UCAs, and
  - Introducing provisions to further enhance the protection of the foreshore scenic (d) character.

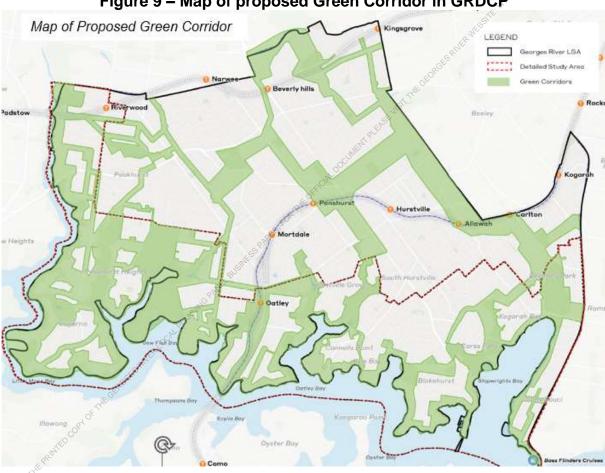


Figure 9 - Map of proposed Green Corridor in GRDCP

54. It is noted that the project timeline will be assessed by the DPE and may be amended by the Gateway Determination.

#### **Next Steps**

The PP will be presented at a future Environment and Planning (E&P) Committee meeting 55. for consideration, including the LPP recommendations. The minutes of the E&P Committee meeting will subsequently be considered at a future Council meeting. If the PP is endorsed by Council, it will be forwarded to the Minister for Planning and Public Spaces for a Gateway Determination under Section 3.34 of the EP&A Act.

#### **ATTACHMENTS**

Nil

See Table 1 for the list of attachment. Attachments are accessible on Council's website: <a href="https://www.georgesriver.nsw.gov.au/Development/Planning-Controls/Planning-Proposals/Planning-Proposal-for-Biodiversity-Character-and-the-Foreshore-Scenic-Protection-Area">https://www.georgesriver.nsw.gov.au/Development/Planning-Controls/Planning-Proposal-for-Biodiversity-Character-and-the-Foreshore-Scenic-Protection-Area</a>

# REPORT TO GEORGES RIVER LOCAL PLANNING PANEL MEETING OF THURSDAY, 20 JUNE 2024

#### LPP023-24 ADDITIONAL AND DIVERSE HOUSING PLANNING PROPOSAL

LPP Report No	LPP023-24	Development Application No	PP2024/0004
Site Address & Ward	Additional and Diverse Housing Planning Proposal		
Locality	Amendment No.10 to the Georges River Local Environmental Plan 2021		
Proposed Development	To prepare an amendment to the Georges River Local Environmental Plan 2021 to create additional and diverse housing across the whole LGA		
Owners	N/A		(i) No.
Applicant	Georges River Counc	oil wife m	
Planner/Architect	N/A	Elokelis .	
Date Of Lodgement	N/A		
Submissions	N/A		
Cost of Works	N/A Julian		
Local Planning Panel Criteria	Direction from the Minister for Planning and Public Spaces under Section 9.1 of the Environmental Planning and Assessment Act 1979 and the charter of the Georges River Local Planning Panel 2018 both specify that the Planning Proposal is to be referred to the Local Planning Panel before it is forwarded for Gateway Determination (approval).		
List of all relevant s.4.15 matters (formerly s79C(1)(a))	N/A – Planning Proposal		
List all documents submitted with this	Attachment 1: Analysis of the impact of the Low and Mid-Rise Housing proposal on the Georges River LGA		
report for the Panel's consideration	Attachment 2: ENV019-24 – Report to Environment and Planning Committee Meeting dated 13 May 2024		
THS STHE PRINTE	Attachment 3: Planning Proposal Report – Additional and Diverse Housing Planning Proposal		
	Attachment 4: Appendix 1 to the Planning Proposal Report – Draft instrument of the amended GRLEP 2021		
	Attachment 5: Appendix 2 to the Planning Proposal Report – Justification of Development Standards		
Report prepared by	Principal Strategic Planner		

#### **RECOMMENDATION**

- a) That the Georges River Local Planning Panel recommends to Council that the Planning Proposal No. 2024/0004 (Additional and Diverse Housing Planning Proposal) to amend the Georges River Local Environmental Plan (GRLEP) 2021 as listed in the Table of Amendments below, be forwarded to the Department of Planning, Housing and Infrastructure (DPHI) for a Gateway Determination under Section 3.34 of the Environmental Planning and Assessment Act 1979, subject to Council receiving a deferral to DPHI's Low and Mid-Rise Housing proposal.
- b) That the Director Environment and Planning be authorised to make minor editorial amendments to the Planning Proposal as required throughout the reporting process.
- c) That the Georges River Local Planning Panel notes that this Planning Proposal will incorporate the amendments proposed by the Biodiversity, Character and FSPA Planning Proposal (PP2024/0002) to implement the Georges River Biodiversity Study and Foreshore Scenic Character Study.

#### **Table of Amendments**

Item No.	Amendment to the GRLEP		
Item 1: Amendment to the Land Use Table	Introduce RFBs as a permissible land use within the R3 zone.		
Item 2:	Amend the minimum subdivision lot size for dual occupancies as follows:		
Clause 4.1A Minimum subdivision lot size for dual	<ul> <li>Land in Zone R2 Low Density Residential to retain the existing 300sqm,</li> </ul>		
occupancies	<ul> <li>Land in Zone R3 Medium Density Residential and Zone R4 High Density Residential reduce from 300sqm to 250sqm,</li> </ul>		
	<ul> <li>Land located within the existing HCAs increase from 300sqm to 325sqm, and</li> </ul>		
	<ul> <li>Land in the existing FSPA, proposed FSPA and proposed UCA (i.e. Area U on the Minimum Lot Size for Dual Occupancy Map) increase from 430sqm to 500sqm.</li> </ul>		
Item 3: Amendment to	There are two components to this amendment:		
Clause 4.1B Minimum lot sizes and special provisions for certain dwellings	1. Reduce the minimum lot size for dual occupancies in all residential zones from 650sqm to 600sqm in R2, 500sqm in R3 and R4 with the exception of land in the existing FSPA, proposed FSPA and proposed UCA and in the existing HCAs, and		

		Add 800sqm minimum lot size and 24m lot width at the front building line for RFBs in the R3 zone.
		Note: minimum lot size for dual occupancies for land in the existing FSPA, proposed FSPA and proposed UCA and in the existing HCAs are outlined in <b>Item 10</b> below.
	Item 4: Amendment to Clause 4.3A Exceptions of height of buildings	Amend the existing 5m height control for multi dwelling housing so this restriction is only applied to the R2 zone.
	Item 5: Amendment to Clause 4.4A Exceptions to floor space ratio – certain residential accommodation	Apply a bonus of 0.2:1 FSR (equating to 1:1 total FSR) for multi dwelling housing and terrace developments on land in the Zone R3 Medium Density Residential.
THE STEE BANKED CORY OF THE BEROOKS AND THE THE STEEL CORY OF THE BEROOKS AND THE STEEL CORY OF THE STEEL CO	accommodation  Item 6: Insert new clause via Schedule 1 Additional permitted uses – No.17 Use of certain land in Zone R2 Low Density Residential	Introduce multi dwelling housing and terraces as permissible land uses within the R2 zone excluding the areas located in the existing HCAs, existing FSPA, proposed FSPA and proposed UCA, comprising of the following components:  Introduce multi dwelling housing and multi dwelling housing (terraces) as a permissible land use across R2 zoned land, excluding the existing HCAs, existing FSPA, proposed FSPA and proposed UCA,  Apply minimum density control of 300sqm per dwelling within the R2 zone for multi dwelling housing and terrace developments,  Continue prohibition of manor houses in the R2 zone, Apply maximum FSR of 0.6:1 for multi dwelling housing and terraces within the R2 zone, excluding land located within the existing HCAs, existing FSPA, proposed FSPA and proposed UCA, and  Apply minimum landscaped area of 20% for multi dwelling housing and terraces within the R2 zone, excluding land
		within the R2 zone, excluding land located within the existing HCAs, existing FSPA, proposed FSPA and proposed UCA.

	Item 7: Continued prohibition of manor houses within the R2 zone	Request the DPHI to continue the prohibition of manor houses within the R2 zone despite the proposed introduction of multi dwelling housing and terraces.
	Item 8: Amendment to Height of Buildings Map	To amend the <i>Height of Buildings Map</i> to increase the height from 9m to 10.5m for all land within the R3 zone.
	Item 9: Amendment to Floor Space Ratio Map	<ul> <li>To amend the Floor Space Ratio Map to increase the FSR from 0.7:1 to 0.8:1 for land within the R3 zone, and</li> <li>To identify all R3 zoned land as "Area 8" to allow a bonus FSR to be applied for multi dwelling housing and terrace</li> </ul>
	Item 10: Amendment to Lot Size for Dual Occupancy Map	developments as per Item 5 above.  To support Item 3 above, the following amendments are proposed to the Minimum Lot Size for Dual Occupancy Map:
	Coodpaney map	<ul> <li>Apply 500sqm to land within R3 and R4 zones,</li> <li>Apply 600sqm to land within the R2 zone,</li> </ul>
	THE STAFFER FOR THE OFFICE	<ul> <li>Retain 650sqm to land within the HCAs,</li> <li>Retain 1,000sqm to land within the existing FSPA as per the Biodiversity, Character and FSPA Planning Proposal, and</li> </ul>
	J.H. Harrie S. Faffe History	Apply 1,000sqm to land within the proposed FSPA and UCA as per the Biodiversity, Character and FSPA Planning Proposal.
Left Oct 5 Milk Los	Item 11: Additional Capacity Areas	The following amendments are proposed to implement the Additional Capacity Areas as recommended by the HCCUDS:
Scot of the		<ul> <li>Rezoning land from R2 to R4 on Park Road and Wright Street,</li> </ul>
this a the banking coard the latest and latest		Increasing the height of the Additional Capacity Areas from 9m and 12m to a range of heights from 19m to 40m as shown on the proposed HOB Map, and
		<ul> <li>Increasing the FSR of the Additional Capacity Areas from 0.55:1 and 1:1 to a range of ratios from 1.3:1 to 3.3:1 as shown on the proposed FSR Map.</li> </ul>

Item 12: Hurstville City Centre	The HCCUDS also conducts block-by-block urban design analysis of the existing building height and FSR controls applied within the City Centre and provides a series of recommendations to update the existing planning controls for the City Centre by rectifying the mismatch between the existing height and FSR development standards. A number of amendments are proposed to the <i>Height of Buildings Map</i> and the <i>Floor Space Ratio Map</i> .
---------------------------------	--

# EXECUTIVE SUMMARY PROPOSAL

- 1. Under S9.1 Ministerial Directions, a planning proposal is to be referred to the local planning panel for advice on whether or not the planning proposal should be forwarded to the Minister for a Gateway Determination under section 3.34 of the *Environmental Planning and Assessment Act 1979*.
- 2. This Planning Proposal (known as the Additional and Diverse Housing Planning Proposal) seeks to amend the *Georges River Local Environmental Plan 2021* (GRLEP) to create capacity for additional and diverse housing across the residential zones of the Georges River Local Government Area (LGA) and to implement the adopted *Hurstville City Centre Urban Design Strategy (2018)*.
- 3. It should be noted the progression of the subject Planning Proposal (i.e. forwarding to the Department of Planning, Housing and Infrastructure (DPHI) seeking a Gateway Determination) will be subject to Council receiving a deferral from the Low and Mid-Rise Housing proposal.
- 4. To ensure development is balanced with the protection of the LGA's biodiversity and character, this Planning Proposal will incorporate the amendments proposed by the Biodiversity, Character and FSPA Planning Proposal (PP2024/0002) to implement the Georges River Biodiversity Study and Foreshore Scenic Character Study.
- 5. In summary, the Additional and Diverse Housing Planning Proposal is comprised of the following components:

#### Item 1: Amendment to the Land Use Table

Introduce residential flat buildings (RFBs) as a permissible land use within Zone R3 Medium Density Residential (R3 zone).

# Item 2: Amendment to Clause 4.1A Minimum subdivision lot size for dual occupancies

Amend the minimum subdivision lot size for dual occupancies as follows:

- Land in Zone R2 Low Density Residential (R2 zone) to retain the existing 300sqm,
- Land in the R3 zone and Zone R4 High Density Residential (R4 zone) reduce from 300sqm to 250sqm,
- Land located within the existing Heritage Conservation Areas (HCAs) increase from 300sqm to 325sqm, and
- Land in the existing Foreshore Scenic Protection Area (FSPA), proposed FSPA and proposed Unique Character Area (UCA) increase from 430sqm to 500sqm.

# Item 3: Amendment to Clause 4.1B Minimum lot sizes and special provisions for certain dwellings

There are two components to this amendment:

- Reduce the minimum lot size for dual occupancies in all residential zones from 650sqm to 600sqm in R2, 500sqm in R3 and R4 with the exception of land in the existing FSPA, proposed FSPA and proposed UCA and in the existing HCAs, and
- Add 800sqm minimum lot size and 24m lot width the front building line for RFBs in the R3 zone.

Note: minimum lot size for dual occupancies for land in the existing FSPA, proposed FSPA and proposed UCA and in the existing HCAs are outlined in **Item 10** below.

#### Item 4: Amendment to Clause 4.3A Exceptions of height of buildings

Amend the existing 5m height control for multi dwelling housing so this restriction is only applied to the R2 zone.

## Item 5: Amendment to Clause 4.4A Exceptions to floor space ratio – certain residential accommodation

Apply a bonus of 0.2:1 floor space ratio (FSR), equating to 1:1 total FSR, for multidwelling housing and terrace developments on land in the R3 zone.

# Item 6: Insert new clause via Schedule 1 Additional permitted uses – No.17 Use of certain land in Zone R2 Low Density Residential

Introduce multi dwelling housing and terraces as permissible land uses within the R2 zone excluding the areas located in the existing HCAs, existing FSPA, proposed FSPA and proposed UCA, comprising of the following components:

- Introduce multi dwelling housing and multi dwelling housing (terraces) as a
  permissible land use across R2 zoned land, excluding the existing HCAs, existing
  FSPA, proposed FSPA and proposed UCA,
- Apply minimum density control of 300sqm per dwelling within the R2 zone for multi dwelling housing and terrace developments,
- Continue prohibition of manor houses in the R2 zone.
- Apply maximum FSR of 0.6:1 for multi dwelling housing and terraces within the R2 zone, excluding land located within the existing HCAs, existing FSPA, proposed FSPA and proposed UCA, and
- Apply minimum landscaped area of 20% for multi dwelling housing and terraces within the R2 zone, excluding land located within the existing HCAs, existing FSPA, proposed FSPA and proposed UCA.

#### Item 7: Continued prohibition of manor houses within the R2 zone

Request the DPHI to continue the prohibition of manor houses within the R2 zone despite the proposed introduction of multi dwelling housing and terraces.

#### Item 8: Amendment to Height of Buildings Map

To amend the *Height of Buildings Map* to increase the height from 9m to 10.5m for all land within the R3 zone.

#### Item 9: Amendment to Floor Space Ratio Map

- To amend the *Floor Space Ratio Map* to increase the FSR from 0.7:1 to 0.8:1 for land within the R3 zone, and
- To identify all R3 zoned land as "Area 8" to allow a bonus FSR to be applied for multi dwelling housing and terrace developments as per **Item 5** above.

#### Item 10: Amendment to Lot Size for Dual Occupancy Map

To support **Item 3** above, the following amendments are proposed to the *Minimum Lot Size for Dual Occupancy Map*:

- Apply 500sqm to land within R3 and R4 zones,
- Apply 600sqm to land within the R2 zone,
- Retain 650sqm to land within the HCAs,
- Retain 1,000sqm to land within the existing FSPA as per the Biodiversity, Character and FSPA Planning Proposal, and
- Apply 1,000sqm to land within the proposed FSPA and UCA as per the Biodiversity, Character and FSPA Planning Proposal.

#### **Item 11: Additional Capacity Areas**

The following amendments are proposed to implement the Additional Capacity Areas as recommended by the HCCUDS:

- Rezoning land from R2 to R4 on Park Road and Wright Street,
- Increasing the height of the Additional Capacity Areas from 9m and 12m to a range of heights from 19m to 40m as shown on the proposed HOB Map, and
- Increasing the FSR of the Additional Capacity Areas from 0.55:1 and 1:1 to a range of ratios from 1.3:1 to 3.3:1 as shown on the proposed FSR Map.

#### **Item 12: Hurstville City Centre**

To update the existing planning controls for the Hurstville City Centre by rectifying the mismatch between the existing height and FSR development standards in accordance with the recommendations of the HCCUDS. A number of amendments are proposed to the *Height of Buildings Map* and the *Floor Space Ratio Map*.

#### SITE AND LOCALITY

6. The subject Planning Proposal applies to land covered by the GRLEP as shown in **Figure 1** below.

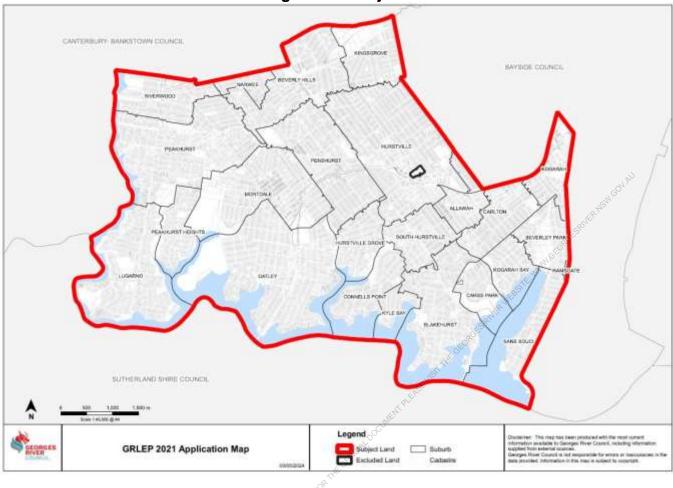


Figure 1 – Subject Land

#### **REPORT IN FULL**

#### **BACKGROUND**

- 7. In late 2023, the NSW Government released a series of reform proposals to dramatically increase the supply of housing by providing bonus height and floor space to developments that contain affordable housing, mandating high density developments around key railway stations and allowing for medium rise housing in areas close to existing public transport, amenities and services.
- 8. Once in effect, the proposed changes will override all local controls specified by individual councils, unless local controls offer greater development potential e.g. more generous height and floor space provisions. In its current state, the provisions within the reforms offer significantly greater development potential than the *Georges River Local Environmental Plan 2021* (GRLEP).
- 9. One of the proposed reforms is the *Low and Mid-Rise Housing* proposal which will increase the capacity for housing numbers and housing styles by permitting dual occupancies on 450sqm lots across the LGA. The proposal also seeks to permit multi dwelling housing and manor houses in the R2 zone and residential flat buildings (RFBs) in the R3 zone within "station and town centre precincts" despite these development types being prohibited in the R3 zone under the GRLEP.
- 10. The full extent of the proposed changes is outlined in the Extraordinary Council Meeting report titled **NSW Government Housing Reforms 2023-24** dated 12 February 2024. An analysis of the impact of the *Low and Mid-Rise Housing* proposal on the Georges River LGA is provided in **Attachment 1**.

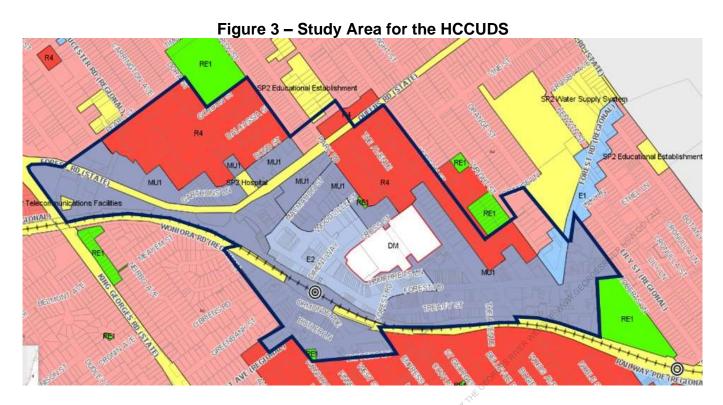
- 11. In response to the *Low and Mid-Rise Housing* proposal, Council at its meeting held on 25 March 2024 partly resolved to request a deferral from the application of the proposed *Low and Mid-Rise Housing* proposal on the basis that Council is committed to the provision of capacity for additional and diverse housing through immediate and midterm changes to local planning controls:
  - (b) That Council commits to the provision of capacity for additional and diverse housing throughout the Georges River Local Government Area (LGA) through immediate changes to local planning controls in response to receiving a deferral from the proposed Low and Mid-Rise Housing Reform.
  - (c) That Council endorses the following housing commitments to be submitted to the Hon. Chris Minns MP and the Hon. Paul Scully MP:
    - (i) Prepare an accelerated planning proposal by July 2024 to amend the Georges River Local Environmental Plan 2021 (GRLEP) to create immediate housing capacity comprising of the following components:
      - a) Review existing controls for dual occupancies,
      - b) Investigate the introduction of medium density villa and townhouse residential developments within the R2 Low Density Residential zone, excluding in Heritage Conservation Areas and the areas identified in the Biodiversity and Character Planning Proposal (Item ENV008-24) as Terrestrial Biodiversity; Foreshore Scenic Protection Areas; and Unique Character Areas.
      - c) Review existing controls within the R3 Medium Density Residential zone,
      - d) Review existing controls within the R4 High Density Residential zone, and
      - e) Implement the Hurstville City Centre Urban Design Strategy (HCCUDS) in accordance with the previous Council resolution dated 25 June 2018 (Item ENV014-18).
- 12. It was identified by Council that the urgent need for increased housing capacity and diversity across the Georges River LGA requires immediate attention but there should be a balance between providing additional dwellings and the protection of existing values such as the natural environment, local heritage, the local character of the LGA's residential suburbs, biodiversity and tree canopy cover.
- 13. The request for a deferral from the application of the proposed *Low and Mid-Rise Housing* proposal was submitted to the Hon. Paul Scully MP on 23 April 2024 in a letter from the Mayor.
- 14. Two Councillor workshops were held in April 2024 to discuss the proposed amendments to the GRLEP which will form the content of the accelerated planning proposal to create immediate housing capacity. The proposed amendments discussed at the Councillor workshops have been informed by the following guiding principles:
  - Retain and protect the existing Heritage Conservation Areas (HCAs),
  - Retain and respect the controls proposed by the Biodiversity, Character and FSPA Planning Proposal (PP2024/0002) – subject areas are the existing Foreshore Scenic Protection Area (FSPA), proposed FSPA and the proposed Unique Character Area (UCA), see Figure 2 below,
  - Retain the existing hierarchy of residential zones with a different set of controls based on the respective density of the zone ranging from low, medium and high,

- Retain existing GRLEP and Georges River Development Control Plan 2021 (GRDCP) controls in relation to landscaping and setback distances to ensure the environment and the existing local character is maintained despite increases in residential density, and
- Retain existing height and FSR controls for dual occupancies in the R2 zone to 0 ensure the landscaped area requirements can be complied with.

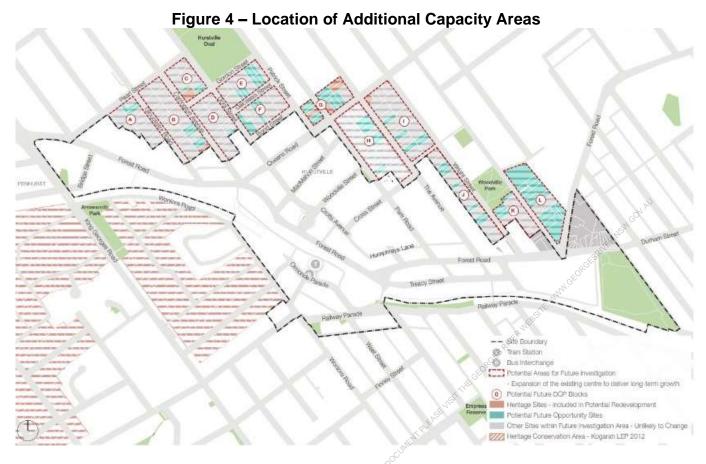
Figure 2 – Location of the existing FSPA, proposed FSPA and proposed UCA



- 15. In addition to the LGA-wide amendments, Council's commitment to providing immediate housing capacity also includes the implementation of the *Hurstville City Centre Urban* Design Strategy (HCCUDS).
- 16. The HCCUDS was prepared in 2018 for the Hurstville City Centre and existing residential areas to the north of the City Centre. The extent of the Study Area for the HCCUDS is outlined in Figure 3 below. The key objectives of the HCCUDS include:
  - To provide a clear approach to the planning controls of the City Centre,
  - To reinforce the role of Hurstville as a gateway to southern Sydney,
  - Fo increase the use of public and active transport to and within the Centre,
  - To strengthen the identity of the Centre,
  - To improve pedestrian network and movement, and
  - To provide planning controls for each street block in the Centre.



- 17. The HCCUDS conducts block-by-block urban design analysis of the existing building height and FSR controls applied within the Study Area and provides a series of recommendations to update the existing planning controls for the City Centre by rectifying the mismatch between the existing height and FSR development standards.
- 18. The HCCUDS also recommends increases to the height and FSR in the Additional Capacity Areas to the north (refer **Figure 4** below) to provide additional dwellings to support the non-residential functions of the City Centre. Within these areas, the HCCUDS identifies opportunity sites where development take up is most likely to occur as these sites are not constrained by fragmented land ownership, strata subdivision or heritage restrictions.



- 19. Subsequently, at its meeting held on 27 May 2024, Council endorsed the preparation of the subject Planning Proposal, known as the Additional and Diverse Housing Planning Proposal, based on the agreed outcomes from the two Councillor workshops. A copy of the report (ENV019-24) is provided in **Attachment 2**. The Resolution is as follows:
  - (a) That Council endorses the preparation of the Additional and Diverse Housing Planning Proposal to amend the Georges River Local Environmental Plan 2021, comprising of the following components:
    - (i) In the R2 zone, reduce the minimum lot size for dual occupancies from 650sqm to 600sqm with the exception of land located within the existing Foreshore Scenic Protection Area (FSPA), proposed FSPA and the proposed Unique Character Area (UCA),
    - (ii) In the R2 zone, increase the minimum subdivision lot size for dual occupancies from 300sqm to 325sqm for land located within the existing Heritage Conservation Areas (HCAs),
    - (iii) In the R2 zone, increase the minimum subdivision lot size for dual occupancies from 430sqm to 500sqm for land located within the existing FSPA, proposed FSPA and the proposed UCA,
    - (iv) In the R2 zone, introduce multi dwelling housing and terraces as permissible land uses with the exception of land located within the existing HCAs, existing FSPA, proposed FSPA and the proposed UCA,
    - (v) In the R2 zone, request continued prohibition of manor houses.
    - (vi) In the R2 zone, introduce minimum density control of 300sqm per dwelling for multi dwelling housing, terraces and manor houses (if prohibition of manor houses is not supported by the DPHI),
    - (vii) In the R2 zone, retain existing maximum FSR of 0.55:1 to 0.6:1 for multidwelling housing and terraces,
    - (viii) In the R3 zone, reduce the minimum lot size for dual occupancies from 650sqm to 500sqm,

- (ix) In the R3 zone, reduce the subdivision minimum lot size for dual occupancies from 300sqm to 250sqm,
- (x) In the R3 zone, introduce residential flat buildings (RFBs) as a permissible land use to facilitate greater development take up,
- (xi) In the R3 zone, introduce minimum lot size of 800sqm and minimum lot width of 24m for RFBs to ensure appropriate development outcomes,
- (xii) In the R3 zone, increase the maximum building height from 9m to 10.5m to offer greater development yield and design flexibility,
- (xiii) In the R3 zone, increase the maximum floor space ratio (FSR) from 0.7:1 to 0.8:1 to offer greater development yield and by extension greater development incentive.
- (xiv) In the R3 zone, apply a bonus FSR of 0.2:1 (total 1:1 FSR) for multi dwelling housing to incentivise the provision of townhouses, and
- (xv) Implement the recommendations of the Hurstville City Centre Urban Design Strategy 2018 (HCCUDS) in relation to land within the Hurstville City Centre and residential zoned land located in the Additional Capacity Investigation Areas.

#### PROPOSAL - SCOPE OF AMENDMENTS

- 20. The Additional and Diverse Housing Planning Proposal will make amendments to the GRLEP for the purpose of demonstrating Council's commitment to create capacity for additional and diverse housing through immediate changes to local planning controls in lieu of the blanket controls proposed by the *Low and Mid-Rise Housing* proposal.
- 21. The subject Planning Proposal will be progressed if Council is successful in seeking a deferral from the *Low and Mid-Rise Housing* proposal.
- 22. In summary, the Additional and Diverse Housing Planning Proposal to amend the GRLEP will include changes based on the following initiatives:
  - More housing capacity through dual occupancies in both the R2 and R3 zones,
  - More diversity in the R2 zone by introducing medium density development, with the exception of manor houses,
  - Encourage development activity in the R3 zone by providing greater development incentive, and
  - Implement the adopted Hurstville City Centre Urban Design Strategy 2018 (HCCUDS).
- 23. Additionally, to ensure development is balanced with the protection of the LGA's biodiversity and character, this Planning Proposal will incorporate the amendments proposed by the Biodiversity, Character and FSPA Planning Proposal (PP2024/0002). Accordingly, this Planning Proposal has been prepared as if the Biodiversity, Character and FSPA Planning Proposal is adopted and effective.
- 24. **Table 1** below itemises the amendments to the GRLEP proposed by this Planning Proposal:

#### Table 1 - Overview of Proposed GRLEP Amendments

Item

#### **Amendment to the GRLEP**

#### Item 1: Amendment to the Land Use Table Introduce RFBs as a permissible land use within the R3 zone.

Addition is shown in red text below:

#### 3 Permitted with consent

Attached dwellings; Bed and breakfast accommodation; Boarding houses; Business identification signs; Car parks; Centre-based child care facilities; Community facilities; Dual occupancies; Dwelling houses; Early education and care facilities; Educational establishments; Emergency services facilities; Environmental facilities; Environmental protection works; Group homes; Health services facilities; Home businesses; Home industries; Jetties; Multi dwelling housing; Neighbourhood shops; Oyster aquaculture; Places of public worship; Public administration buildings; Recreation areas; Residential Flat Buildings; Respite day care centres; Roads; Secondary dwellings; Semi-detached dwellings; Seniors housing; Tank-based aquaculture

#### Item 2: Amendment to Clause 4.1A Minimum subdivision lot size for dual occupancies Amend the minimum

Amend the minimum subdivision lot size for dual occupancies as follows:

- Land in the R2 zone to retain the existing 300sqm,
- Land in the R3 and R4 zones to reduce from 300sqm to 250sqm,
- Land located within the existing HCAs increase from 300sqm to 325sqm, and
- Land in the existing FSPA, proposed FSPA and proposed UCA (i.e. Area U on the Minimum Lot Size for Dual Occupancy Map) increase from 430sqm to 500sqm.

Amendments proposed by this Planning Proposal are shown in red text, and amendments proposed by the Biodiversity, Character and FSPA Planning Proposal are shown in green text below:

#### Clause 4.1A Minimum subdivision lot size for dual occupancies

- (2) Despite clauses 4.1 and 4.1B, development consent may be granted for the subdivision of land—
- (a) in Zone R2 Low Density Residential, Zone R3 Medium Density Residential or Zone R4 High Density Residential if—
  - (i) there is a dual occupancy on the land that was lawfully erected or a dual occupancy is proposed on the land, and
  - (ii) the lot size for each resulting lot will be at least 300 square metres, or
- (b) in the Foreshore Scenic Protection Area on land as identified as on the Foreshore Scenic Protection Area Map-on land identified as "Area U" on the Minimum Lot Size for Dual Occupancy Map if—
  - (i) there is a dual occupancy on the land that was lawfully erected or a dual occupancy is proposed on the land, and
  - (ii) the lot size for each resulting lot will be at least 430-500 square metres.
- (c) in Zone R3 Medium Density Residential or Zone R4 High Density Residential
  - (i) there is a dual occupancy on the land that was lawfully erected or a dual occupancy is proposed on the land, and
  - (ii) the lot size for each resulting lot will be at least 250 square metres, or
- (d) on land identified as a Heritage Conservation Area on the Heritage Map if
  - (i) there is a dual occupancy on the land that was lawfully erected or a dual occupancy is proposed on the land, and
  - (ii) the lot size for each resulting lot will be at least 325 square metres.
- (3) If a lot is a battle-axe lot or other lot with an access handle, the area of the access handle and any right of carriageway is not to be included in calculating the lot size.

#### Item Amendment to the GRLEP

Item 3: Amendment to Clause 4.1B Minimum lot sizes and special provisions for certain dwellings

There are two components to this amendment:

#### Component 1:

Reduce the minimum lot size for dual occupancies in all residential zones (600sqm in R2 zones, 500sqm in R3 and R4 zones) with the exception of land in the existing FSPA, proposed FSPA and proposed UCA and in the existing HCAs, and

#### Component 2:

Introduce 800sqm lot size and 24m width for RFBs in R3 zones.

Note: Component 1 will be supported by changes to the Minimum Lot Size for Dual Occupancy Map (see Item 10 below). Amendments proposed by this Planning Proposal are shown in red text, and amendments proposed by the Biodiversity, Character and FSPA Planning Proposal are shown in green text below:

# Clause 4.1B Minimum lot sizes and special provisions for certain dwellings

. . .

- (2) Development consent must not be granted to development on a lot in a zone shown in Column 2 of the table to this clause for a purpose shown in Column 1 of the table opposite that zone unless—
  - (a) the area of the lot is equal to or greater than the area specified for that purpose and shown in Column 3 of the table, and
  - (b) the width of the lot at the front building line is equal to or greater than the width specified for that purpose and shown opposite in Column 4 of the table.

Column 1	Column 2	Column 3	Column 4
Attached	Zone R3 Medium	800 square	21 metres
dwellings	Density Residential	metres	
Attached	Zone R4 High Density	800 square	21 metres
dwellings	Residential	metres	
Dual	Zone R2 Low Density	<del>650</del> 600 square	15 metres
occupancies	Residential	metres	
Dual	Zone R3 Medium	<del>650</del> 500 square	15 metres
occupancies	Density Residential	metres	
Dual	Zone R4 High Density	<del>650</del> 500 square	15 metres
occupancies	Residential	metres	
Manor houses	Zone R3 Medium	800 square	18 metres
	Density Residential	metres	
Manor houses	Zone R4 High Density	800 square	18 metres
	Residential	metres	
Multi dwelling	<sup>©</sup> Zone R3 Medium	800 square	18 metres
housing	Density Residential	metres	
Multi dwelling	Zone R4 High Density	800 square	18 metres
housing	Residential	metres	
Multi dwelling	Zone R3 Medium	800 square	21 metres
housing	Density Residential	metres	
(terraces)			
Multi dwelling	Zone R4 High Density	800 square	21 metres
housing	Residential	metres	
(terraces)			
Residential flat	Zone R3 Medium	800 square	24 metres
buildings	Density Residential	metres	

- (3) Development consent must not be granted for the erection of a dual occupancy in "Area U" on the Minimum Lot Size for Dual Occupancy Map in the Foreshore Scenic Protection Area as identified on the Foreshore Scenic Protection Area Map unless the lot has an area of at least 1,000 square metres as shown on the Lot Size for Dual Occupancy Map.
- . . .
- (7) Development consent must not be granted for the erection of a dual occupancy on land identified as a Heritage Conservation Area on the Heritage Map unless the lot has an area of at least 650 square metres as shown on the Lot Size for Dual Occupancy Map.

## Item 4: Amendment to Clause 4.3A

Amendments proposed by this Planning Proposal are shown in red text below:

# Exceptions of height Clause 4.3A Exceptions to height of buildings

of buildings

Amend the existing 5m height control for multi dwelling housing so this restriction only applies to the R2 zone.

(2) Despite clause 4.3—

- (a) the maximum height of a dual occupancy on land in Zone R3 Medium Density Residential or Zone R4 High Density Residential is 9 metres above ground level (existing), and
- (b) the maximum height of a building that forms part of multi dwelling housing on land in Zone R2 Low Density Residential is 5 metres above ground level (existing) if the building is adjacent to the rear boundary of the lot.

Item 5: Amendment to Clause 4.4A Exceptions to floor space ratio – certain residential accommodation

Apply a bonus of 0.2:1 FSR (equating to 1:1 total FSR) for multi dwelling housing and terrace developments on land in the R3 zone.

Amendments proposed by this Planning Proposal are shown in red text below:

### Clause 4.4A Exceptions to floor space ratio—certain residential accommodation

Insert the following subclause at the end:

(7) The maximum floor space ratio for multi dwelling housing and multi dwelling housing (terraces) on land identified as "Area 8" on the Floor Space Ratio Map must not exceed 1:1.

Item 6: Insert new clause within Schedule 1 Additional permitted uses – No.17 Use of certain land in Zone R2 Low Density Residential

Introduce multi dwelling housing and terraces as permissible land uses within the R2 zone excluding the areas located in the existing HCAs, existing FSPA, proposed FSPA and proposed UCA. The proposal includes the following components:

Introduce multi
dwelling housing
and multi dwelling
housing (terraces)
as permissible land
uses across R2
zoned land, with
the exception of
land located within
the existing HCAs,
existing FSPA,
proposed FSPA
and proposed UCA
(see Figure 5),

Amendments proposed by this Planning Proposal are shown in red text below. Drafting of this clause is based on Clause 4.5A of the Pittwater LEP 2014.

#### Schedule 1 Additional permitted uses

Insert the following clause as No.17 after existing No.16:

#### 17 Use of certain land in Zone R2 Low Density Residential

- (1) This clause applies to the following land in Zone R2, identified as "Area C" on the Additional Permitted Uses Map.
- (2) Development for the purpose of multi dwelling housing and multi dwelling housing (terraces) is permissible with development consent.
- (3) Development consent must not be granted to development for a purpose specified in Column 1 of the table to this clause on land in the zone or area shown opposite that development in Column 2 of that table unless the development complies with the density requirements specified in Column 3 of that table.

(4) In this clause -

Column 1	Column 2	Column 3
Specified development	Zone	Density
Multi dwelling housing	Zone R2 Low Density Residential	A maximum of 1 dwelling per 300 square metres of site area
Multi dwelling housing (terraces)	Zone R2 Low Density Residential	A maximum of 1 dwelling per 300 square metres of site area

- (5) The maximum floor space ratio must not exceed 0.6:1.
- (6) Development consent must not be granted to development on the land to which this clause applies unless 20% of the site area consists of landscaped areas.

Figure 5 – Map showing extent of No.17 APU

# Apply minimum density control of 300sqm per dwelling within the R2 zone for multi dwelling housing and terrace developments,

- Continue prohibition of manor houses in the R2 zone due to incompatibility with the desired future character of the zone,
- Apply maximum
   FSR of 0.6:1 for
   multi dwelling
   housing and
   terraces within the
   R2 zone, excluding
   land located within
   the existing HCAs,
   existing FSPA,
   proposed FSPA
   and proposed
   UCA, and
- Apply minimum landscaped area of 20% for multi dwelling housing and terraces within the R2 zone, excluding land located within the existing HCAs, existing FSPA, proposed FSPA and proposed UCA.

# Amendment to the GRLEP Lagend Antinonal Permitted Uses Map Amendment to Additional Permitted Uses Map Amendment to Additional Permitted Uses Map

# Item 7: Continued prohibition of manor houses within the R2 zone

Introducing multi dwelling housing into the R2 zone will allow terraces and manor houses as permissible land uses through the *State Environmental Planning Policy (Exempt and Complying Development Codes) 2008.*However, as part of this Planning Proposal, Council is seeking manor houses to be prohibited within the R2 zone due to the incompatible built form and character of manor house developments within the low density setting of the LGA's suburbs.

# Item 8: Amendment to Height of Buildings Map

To amend the *Height* of *Buildings Map* to increase the height from 9m to 10.5m for

Mapping change only – *Height of Buildings Map.* Refer **Figure 6** below for the location of existing R3 zoned land.

To enable viable development outcomes for small-scale RFBs within the R3 zone, it is proposed to increase the maximum building height from 9m to 10.5m across all R3 zoned land. A height of 10.5m will allow 3 storey RFBs and 2.5 storey built forms (2 storey + attic) for multi dwelling housing developments.

# Item all land within the R3 zone.

# Item 9: Amendment to Floor Space Ratio Map

To amend the *Floor Space Ratio Map* to:

- (i) Increase the FSR from 0.7:1 to 0.8:1 for land within the R3 zone, and
- (ii) Identify all R3 zoned land as "Area 8" to allow a bonus FSR to be applied for multi dwelling housing and terrace developments as per **Item 5** above.

#### Amendment to the GRLEP

Mapping change only – *Floor Space Ratio Map*. The increase in maximum permissible FSR from 0.7:1 to 0.8:1 and the identification of "Area 8" is to be applied to the existing R3 zones as shown in **Figure 6** below.

Figure 6 – Map showing location of existing R3 zones



#### Item 10: Amendment to Lot Size for Dual Occupancy Map To support Item 3

above, the following amendments are proposed to the Minimum Lot Size for Dual Occupancy Map:

- 500sqm to land within the R3 and R4 zones
- 600sqm to land within the R2 zones
- 650sqm to land within the HCAs
- 1,000sqm to land within the existing FSPA, proposed FSPA and proposed UCA as per the Biodiversity, Character and FSPA Planning Proposal

Mapping change only — *Minimum Lot Size for Dual Occupancy Map.*As outlined above in **Item 3**, the amendment to the *Minimum Lot Size for Dual Occupancy Map* supports the proposed amendments to *Clause 4.1B Minimum lot sizes and special provisions for certain dwellings*, as shown in **Figure 7** below.

#### 13. Figure 7 – Proposed Minimum Lot Size for Dual Occupancy Map



#### Item

# Item 11: Additional Capacity Areas

The following amendments are proposed to implement the Additional Capacity Areas as recommended by the HCCUDS:

- Rezoning land from R2 to R4 on Park Road and Wright Street,
- Increasing the height of the Additional Capacity Areas from 9m and 12m to a range of heights from 19m to 40m as shown on the proposed HOB Map, and
- Increasing the FSR of the Additional Capacity Areas from 0.55:1 and 1:1 to a range of ratios from 1.3:1 to 3.3:1 as shown on the proposed FSR Map.

#### Amendment to the GRLEP

Mapping change only – Land Zoning Map, Height of Buildings Map, and Floor Space Ratio Map.

The HCCUDS was prepared in 2018 for the Hurstville City Centre and existing residential areas to the north of the City Centre.

The strategy recommends increases to the height and FSR in the Additional Capacity Areas to the north to provide additional dwellings to support the non-residential functions of the City Centre. A block-by-block analysis was conducted by the HCCUDS and development opportunity sites within the Additional Capacity Areas were identified based on the following criteria:

- Not heritage items
- Not part of a development application or planning proposal
- Has 8 or less lots (i.e. not an existing RFB development)

Within the identified opportunity sites of the Additional Capacity Areas, it is estimated the recommended HCCUDS controls will create capacity for approximately 190 additional dwellings (see **Figure 8** below).

Figure 8 - Location of Additional Capacity Areas



14. Amendments to the height and FSR within the Additional Capacity Areas is shown in **Figure 9 and 10** below.

Figure 9 – Proposed amendments to the Height of Buildings Map for Additional Capacity Areas

**Item** 



Figure 10 – Proposed amendments to the Floor Space Ratio Map for Additional Capacity Areas



# Item 12: Hurstville City Centre

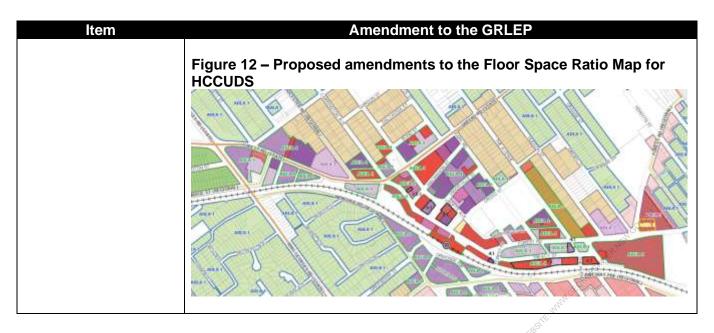
To update the existing planning controls for the City Centre by rectifying the mismatch between the existing height and FSR development standards.

Mapping change only - Height of Buildings Map and Floor Space Ratio Map.

The HCCUDS also conducts block-by-block urban design analysis of the existing building height and FSR controls applied within the City Centre. This Item seeks to implement the recommendations of the HCCUDS by making amendments to the height and FSR as shown in **Figure 11 and 12** below.

Figure 11 – Proposed amendments to the Height of Buildings Map for HCCUDS





- 25. The proposed amendments (and the reasons for the amendments) are detailed within the draft Planning Proposal Report provided in **Attachment 3.**
- 26. Detailed justification for the proposed development standards including urban design testing is provided in **Attachment 4.**

#### ASSESSMENT OF THE PLANNING PROPOSAL

- 27. The DPHI's Local Environmental Plan Making Guideline dated August 2023 outlines the matters for consideration when describing, evaluating and justifying a planning proposal, including an assessment of a detailed assessment and justification of the strategic and site-specific merit of the proposed amendments.
- 28. The detailed assessment of this Planning Proposal is provided in **Attachment 3.** The following headings provide an overview of the alignment between this Planning Proposal and the strategic context, relevant *State Environmental Planning Policies* (SEPPs) and S9.1 Ministerial Directions.

#### Consistency with strategic context

29. A summary of the alignment between this Planning Proposal and the relevant *Greater Sydney Region Plan(Region Plan)* direction, *South District Plan* planning priority and *Georges River Local Strategic Planning Statement 2040* (LSPS) planning priority is categorised by the themes of infrastructure and collaboration, liveability and productivity in **Table 2** below:

Table 2 – Summary of Alignment with Strategic Planning Framework

Strategic Planning Framework	LSPS Planning Priority	Comment
Theme: Infrastructure and	l collaboration	
Region Plan Direction	P1. We have a range of	The Georges River LGA is located 17km from
A city supported by	frequent, efficient transport	the Sydney CBD and is serviced by two train
infrastructure	options to connect people,	lines (the T4 and the T8 lines) and several
	goods, services,	arterial roads, providing efficient access to
South District	businesses and educational	Sydney CBD, Sydney Airport and Port Botany.
Plan Planning Priority	facilities	Therefore, the LGA is considered to have a
S1. Planning for a city		reasonable level of accessibility to existing
supported by infrastructure	P10. Homes are supported	transport infrastructure.
	by safe, accessible, green,	

Strategic Planning	LSPS Planning Priority	Comment
Framework	clean, creative and diverse facilities, services and spaces	Almost all residents within the Georges River LGA are within 400m walking distance of a local and neighbourhood scale open space. Areas with limited access to open space are located in existing high density areas, for example Kogarah and Hurstville. This Planning Proposal seeks to provide capacity for additional dwellings in the R2 and R3 zones. These areas are generally within 400m of a local and neighbourhood scale open space.
Theme: Liveability		
Region Plan Directions A city for people Housing the city A city of great places	P9. A mix of well-designed housing for all life stages caters for a range of lifestyle needs and incomes	This Planning Proposal provides additional housing and increased housing diversity through the up-zoning of existing low and medium density residential areas.
South District Plan Planning Priorities S4. Fostering healthy, creative, culturally rich and socially connected communities	P10. Homes are supported by safe, accessible, green, clean, creative and diverse facilities, services and spaces	The introduction of multi dwelling housing into the R2 zone and the introduction of RFBs into the R3 zone allows a range of housing typologies to be delivered in response to the Georges River community's need for more housing choice.
S5. Providing housing supply, choice and affordability with access to jobs, services and public transport  S6. Creating and renewing	P19. Everyone has access to quality, clean, useable, passive and active, open and green spaces and recreation places	Furthermore, the inclusion of density controls in the R2 zone for medium density development as well as the introduction of lot width and lot size controls for RFBs in the R3 zone will enable the provision of a diverse selection of housing products that are consistent with the LGA's character.
great places and local centres, and respecting the District's heritage	SCAL HAMING PARE HIS	Additionally, the retention of minimum lot size controls for dual occupancies within the existing HCAs will ensure the LGA's heritage character is protected.
Theme: Productivity	A STATE OF THE STA	
Region Plan Direction Jobs and skills for the city  South District Plan Planning Priority S9. Growing investment, business opportunities and jobs in strategic centres	P12. Land is appropriately zoned for ongoing employment growth	The implementation of the HCCUDS ensures ongoing viability of the Hurstville City Centre (zoned E2 and MU1) by rectifying the existing mismatch between height and FSR controls. As part of the HCCUDS recommendations, uplift in the form of significant increases in height and FSR (from 15m and 3:1 FSR to 55m and 7:1 FSR) is provided to a number of sites on Treacy Street which will encourage development to occur.
		The existing non-residential FSR requirement within the GRLEP remains unchanged and therefore protects the provision of employment floor space in the E1 and MU1 zoned land within the Hurstville City Centre.  Furthermore, the uplift proposed for the Additional Capacity Areas to the north of the Hurstville City Centre provides capacity for

Strategic Planning Framework	LSPS Planning Priority	Comment
		additional dwellings to support the non- residential functions by increasing demands for the goods and services offered by this strategic centre.

<u>Consistency with SEPPs</u>
30. The Planning Proposal is consistent with the following relevant SEPPs as assessed below in Table 3 below:

Table 3 - Consistency with SEPPs

		sistency with SEPPs
SEPP	Consistency	Comment
State Environmental Planning Policy (Biodiversity and Conservation) 2021	Yes	Some R2 zoned land within the LGA has been identified as containing Sydney Turpentine-Ironbark Forest (STIF), which is identified as a critically endangered ecological community in the <i>Biodiversity Conservation Act 2016</i> . It should be noted that the existing R2 zoned land where STIF is identified is unlikely to exceed the biodiversity offsets scheme threshold due to existing lot sizes being less than 0.25ha in site area. Nonetheless, any future development applications will be required to address the provisions of this SEPP, including the preparation of Biodiversity Impact Assessment Reports where required.  Accordingly, the Planning Proposal is consistent with this SEPP.
State Environmental Planning	Yes	The Codes SEPP gives regard to the lot size
Policy (Exempt and Complying Development Codes) 2008	Mark Chill the thirty of the factor of the f	requirements specified by LEPs for dual occupancies, manor house and terrace developments by mandating the development to comply with the minimum lot size area specified by the relevant LEP. The introduction of lot size development standards for 'manor houses' and 'multi dwelling housing (terraces)' within the R2 zone is consistent with the intent of this SEPP. The proposed lot width requirements for RFBs in the R3 zone will only be applicable to development applications and does not contradict or hinder the application of this SEPP.  Accordingly, the Planning Proposal is not inconsistent with this SEPP.
State Environmental Planning Policy (Housing) 2021	Yes	The Planning Proposal does not propose any changes which will contradict or hinder the application of this SEPP in relation to the provision of affordable housing and diverse housing.  The introduction of minimum lot size and lot width provisions for RFBs within the R3 zone is consistent with the objective of this SEPP by reinforcing the importance of designing housing in a way that reflects and enhances its locality. Any future development applications proposing RFBs and shop top housing will be required to address the provisions of the SEPP and the Apartment Design Guide.  Accordingly, the Planning Proposal is consistent with this SEPP.

SEPP	Consistency	Comment
State Environmental Planning Policy (Industry and Employment) 2021	Yes	The Georges River LGA is not located within the Western Sydney employment area. The Planning Proposal does not propose any changes which will contradict or hinder the application of this SEPP in relation to advertising and signage.  Accordingly, the Planning Proposal is not inconsistent with the SEPP.
State Environmental Planning Policy (Planning Systems) 2021	Yes	The Planning Proposal is not inconsistent with the SEPP as it does not affect State infrastructure.
State Environmental Planning Policy (Precincts—Central River City) 2021	Yes	The Georges River LGA is located within the Central River City but does not contain any precincts or growth areas identified by this SEPP.  Accordingly, the Planning Proposal is not
State Environmental Planning Policy (Precincts—Eastern Harbour City) 2021	N/A	inconsistent with the SEPP.  Not applicable, the Georges River LGA is not located within the Eastern Harbour City.
State Environmental Planning Policy (Precincts—Regional) 2021	N/A	Not applicable, the Georges River LGA is not located within a Regional area.
State Environmental Planning Policy (Precincts—Western Parkland City) 2021	N/A	Not applicable, the Georges River LGA is not located within the Western Parkland City.
State Environmental Planning Policy (Primary Production) 2021	N/A	Not applicable, the Georges River LGA does not contain land used for primary production.
State Environmental Planning Policy (Resilience and Hazards) 2021	Yes	The Planning Proposal does not propose any changes which will contradict or hinder the application of this SEPP in relation to coastal management.  The Planning Proposal does not propose any hazardous and offensive development. The land that is proposed to be rezoned and uplifted under the Planning Proposal is currently zoned residential; and is long established, urban land with historical residential use. Therefore, the areas proposed for uplift are unlikely to be contaminated.  Accordingly, the Planning Proposal is consistent with this SEPP.
State Environmental Planning Policy (Resources and Energy) 2021	Yes	The Planning Proposal does not contain any planning provisions relating to development of mineral, petroleum and extractive material resources. Accordingly, the Planning Proposal is not inconsistent with the SEPP.
State Environmental Planning Policy (Sustainable Buildings) 2022	Yes	The Planning Proposal does not contain any planning provisions which will contradict or hinder the application of this SEPP in relation to BASIX for residential development or the SEPP's requirements for non-residential development.  Accordingly, the Planning Proposal is not inconsistent with the SEPP.
State Environmental Planning Policy (Transport and Infrastructure) 2021	Yes	The Planning Proposal does not contain any planning provisions which will affect or hinder the delivery of infrastructure, educational establishments

SEPP	Consistency	Comment
		and child care facilities or major infrastructure
		corridors.
		Accordingly, the Planning Proposal is not
		inconsistent with the SEPP.

#### Consistency with S9.1 Ministerial Directions

- 31. Ministerial Directions under Section 9.1 of the *Environmental Planning and Assessment Act 1979* (EP&A Act) set out a range of matters to be considered when preparing an amendment to a Local Environmental Plan.
- 32. The Planning Proposal is consistent with the following relevant Ministerial Directions as assessed in **Table 4** below.

**Table 4 – Consistency with S9.1 Ministerial Directions** 

Ministerial Direction	Consistency	Comment
Focus area 1: Planning System		Įį.
1.1 Implementation of Regional Plans	Yes	The Planning Proposal is consistent with the <i>Greater</i> Sydney Region Plan and the South District Plan, see <b>Table 3</b> above.
1.2 Development of Aboriginal Land Council land	N/A	Not applicable, the Georges River LGA does not contain Aboriginal Land Council land.
1.3 Approval and Referral Requirements	Yes	The Planning Proposal does not seek to make any additional provisions that require the concurrence, consultation or referral of development applications to a Minister or public authority.
1.4 Site Specific Provisions	Yes	The Planning Proposal is comprised of amendments to LGA-wide planning provisions and does not contain any restrictive site specific planning controls.
1.4A Exclusion of Development Standards from Variation	Yes Path Dishes Parker	The Planning Proposal does not propose to introduce or alter an existing exclusion to Clause 4.6 of a Standard Instrument LEP or an equivalent provision of any other environmental planning instrument.
Focus Area 3: Biodiversity an	d Conservation	
3.1 Conservation Zones	Yes	The Planning Proposal does not affect land within a conservation zone or land otherwise identified for environment conservation or protection purposes in a LEP.
3.2 Heritage Conservation	Yes	The Planning Proposal does not seek to amend existing heritage conservation provisions.
3.3 Sydney Drinking Water Catchments	N/A	Not applicable
3.4 Application of C2 and C3 Zones and Environmental Overlays in Far North Coast LEPs	N/A	Not applicable, this Direction applies to the Ballina, Byron, Kyogle, Lismore and Tweed LGAs.
3.5 Recreation Vehicle Areas	Yes	The Planning Proposal does not contain amendments which will impact the ability for land to be developed for the purpose of a recreation vehicle area (within the meaning of the <i>Recreation Vehicles Act 1983</i> ).
3.6 Strategic Conservation Planning	N/A	Not applicable, the Planning Proposal does not affect avoided land or strategic conservation areas as defined by the State Environmental Planning Policy (Biodiversity and Conservation) 2021.

Ministerial Direction	Consistency	Comment
3.7 Public Bushland	Yes	The Planning Proposal seeks to provide capacity for
on rabile Basillana	. 55	additional housing in existing R2, R3 and MU1 zones
		and does not propose any changes to existing
		controls protecting bushland in urban areas.
3.8 Willandra Lakes Region	N/A	Not applicable, the Georges River LGA is not located
9		within the Willandra Lakes Region.
3.9 Sydney Harbour	N/A	Not applicable, the Planning Proposal does not affect
Foreshores and Waterways		land within the Foreshores and Waterways Area as
Area		defined in the State Environmental Planning Policy
		(Biodiversity and Conservation) 2021.
3.10 Water Catchment	Yes	The Planning Proposal seeks to provide capacity for
Protection		additional housing in existing R2, R3 and MU1
		zones. Any development within the Georges River
		LGA must comply with Council's Stormwater
		Management Policy to ensure appropriate drainage
		systems are provided and integrated into Council's drainage network with minimal impact on existing
		users or catchment areas.
Focus Area 4: Resilience and	Hazards	users of catchinent areas.
4.1 Flooding	Yes	This Planning Proposal does not seek to amend the
1.11 looding	100	existing flood planning provisions within the GRLEP.
		Measures such as freeboard above the flood level
		will need to be implemented in future
		developments in accordance with the flood planning
		clause.
4.2 Coastal Management	Yes	The Planning Proposal includes amendments that
		will result in residential intensification on land located
		within the coastal zone as defined by the Coastal
		Management Act 2016. A total of 104 lots are
	D. R. Eller	affected, a breakdown of the location of affected lots
	WESS.	is provided below:
	EL BUST	28 lots in Connells Point
	G P A A A	17 lots in Hurstville Grove
	MIN	59 lots in Riverwood
4-		However, none of the affected lots are affected by
in the latter of		coastal hazards (e.g. sea level rise) and therefore
S RAVE		the impact of residential intensification on the above
iko Car		land is considered to be of minor significance.
i,ke <sup>ck</sup>		Accordingly, the Planning Proposal is consistent with this SEPP.
4.3 Planning for Bushfire	Yes	The proposed rezoning and uplift that will result in
Protection	103	residential intensification under the Planning
DENTIL DELIVERY		Proposal is located in existing urban areas and are
ETHE.		not located in areas known to be bushfire affected.
4.4 Remediation of	Yes	The land that is proposed to be rezoned and uplifted
Contaminated Land		under the Planning Proposal is currently zoned
		residential; and is long established, urban land with
		historical residential use. Therefore, the areas
		proposed for rezoning are unlikely to be
		contaminated.
4.5 Acid Sulfate Soils	Yes	The Planning Proposal does not seek to introduce or
		change provisions relating to Acid Sulfate Soils.
4.6 Mine Subsidence and	N/A	Not applicable, the Georges River LGA does not
Unstable Land		contain land that is within a declared mine
		subsidence district.
Focus Area 5: Transport and	Infrastructure	

Ministerial Direction	Consistency	Comment
5.1 Integrating Land Use and Transport	Yes	The Planning Proposal proposes minor alterations to provisions relating to urban land, however, is consistent with <i>Improving Transport Choice – Guidelines for planning and development</i> (DUAP 2001), and <i>The Right Place for Business and</i>
5.2 Reserving Land for Public Purposes	Yes	Services – Planning Policy (DUAP 2001).  The Planning Proposal does not propose to make any changes to land reservations.
5.3 Development Near Regulated Airports and Defence Airfields	N/A	Not applicable, the Planning Proposal does not create, alter or remove a zone or a provision relating to land near a regulated airport which includes a defence airfield.
5.4 Shooting Ranges	N/A	Not applicable, the Georges River LGA does not contain land where shooting ranges are permissible.
Focus Area 6: Housing		
6.1 Residential Zones	Yes	The Planning Proposal seeks to provide capacity for additional housing in existing R2, R3 and MU1 zones. The introduction of multi dwelling housing and terraces in the R2 zone and RFBs in the R3 zone will broaden the housing choice in the LGA. The LGA-wide approach to residential intensification enables the increased demand on existing infrastructure and services to be distributed. The proposed introduction of density controls for medium density development in the R2 zone and minimum lot size and lot width controls for RFBs in the R3 zone ensures new development sites have the physical capacity to accommodate a good design outcome.  Accordingly, the Planning Proposal is consistent with
6.2 Caravan Parks and	Yes	this SEPP. The Planning Proposal does not propose to permit
Manufactured Home Estates	TGS HUSINES	development for the purposes of a caravan park or manufactured home estate.
Focus Area 7: Industry and E		
7.1 Employment Zones	⊱Yes	The Planning Proposal ensures the ongoing viability of the Hurstville City Centre (zoned E2 and MU1) by rectifying the existing mismatch between height and FSR controls. The Planning Proposal also seeks to provide uplift on Treacy Street to encourage development. The existing non-residential FSR requirement within the GRLEP remains unchanged and therefore protects the provision of employment floor space in the E1 and MU1 zoned land within the Hurstville City Centre.
7.2 Reduction in non-hosted short-term rental accommodation period	N/A	Not applicable, this Direction applies to Byron Shire Council.
7.3 Commercial and Retail Development along the Pacific Highway, North Coast	N/A	Not applicable, this Direction applies to Port Stephens Shire and Tweed Shire Councils.
Focus Area 8: Resources and	Energy	
8.1 Mining, Petroleum Production and Extractive Industries	Yes	The Planning Proposal provides additional housing capacity on existing residential-zoned land and will not impact the future extraction of State or regionally significant reserves of coal, other minerals, petroleum and extractive materials.
Focus Area 9: Primary Produc	ction	

Ministerial Direction	Consistency	Comment
9.1 Rural Zones	N/A	Not applicable, the Georges River LGA does not
		contain any rural zones.
9.2 Rural Lands	N/A	Not applicable, the Georges River LGA does not
		contain any rural lands.
9.3 Oyster Aquaculture	N/A	Not applicable, the Georges River LGA does not
		contain any Priority Oyster Aquaculture Areas.
9.4 Farmland of State and	N/A	Not applicable, this Direction applies to Ballina Shire,
Regional Significance on the		Byron Shire, Kyogle Shire, Lismore City, Richmond
NSW Far North Coast		Valley and Tweed Shire LGAs.

#### Consistency with relevant Key Government Priorities

- 33. The Planning Proposal is consistent with the NSW Government's priority of delivering at least 314,000 new homes by 2029 by creating capacity for approx. additional 8,245 dwellings in the Georges River LGA.
- 34. The breakdown of the location of the additional capacity is as follows:
  - Capacity for an additional 1,340 dwellings in the R2 zone from increased dual occupancies,
  - Capacity for an additional 5,800 dwellings in the R2 zone from permitting multi dwelling housing and terraces,
  - Capacity for an additional 700 dwellings in the R3 zone from increasing the FSR and allowing bonus floor space for multi dwelling housing development,
  - Capacity for an additional 406 dwellings from implementing the HCCUDS.

#### **COMMUNITY CONSULTATION**

- 35. Should the Planning Proposal be supported it will be forwarded to the Minister for Planning and Public Spaces requesting a Gateway Determination.
- 36. If a Gateway Determination (Approval) is issued, it is anticipated that the Planning Proposal will be exhibited for a minimum of 28 days in accordance with the provisions of the EP&A Act and its Regulations 2021, and any requirements of the Gateway Determination.
- 37. Exhibition material, including plain English explanatory information, fact sheets, description of the objectives and intended outcomes, copy of the Planning Proposal and relevant maps will be available for viewing during the exhibition period on Council's website and hard copies available at Council offices and libraries.
- 38. Notification of the public exhibition will be through:
  - Newspaper advertisement in The Leader,
  - Exhibition notice on Council's website,
  - Community engagement project on Council's YourSay website,
  - Notices in Council offices and libraries.
  - Letters to landowners of properties affected by a proposed change in the planning controls, and
  - Letters to State and Commonwealth Government agencies identified in the Gateway Determination.

#### **NEXT STEPS**

39. The subject Planning Proposal will be progressed if Council is successful in seeking a deferral from the *Low and Mid-Rise Housing* proposal.

40. The anticipated project timeline for the preparation of the Additional and Diverse Housing Planning Proposal is shown in **Table 5** below:

Table 5 – Anticipated Planning Proposal Timeline

Table 6 7 (Interpreted Flamming Frepodar	
Task	Anticipated Timeframe
Prepare Planning Proposal	May-June 2024
Referral to LPP in accordance with S9.1 Ministerial Directions	June 2024
Report to Council on Planning Proposal seeking endorsement	July 2024
to forward Planning Proposal for a Gateway Determination	
Planning Proposal to be forwarded to the DPHI for a Gateway	July 2024
Determination	NA NA
Anticipated commencement date (date of Gateway	September 2024
Determination)	3WE 2.1
Timeframe for public exhibition (including both government	October-November 2024
agency and community consultation as required by Gateway	, we to
Determination)	Air Comments
Timeframe for consideration of submissions	December 2024
Report to Council on community consultation and finalisation	February 2025
Submission to the Department to finalise the Planning Proposal	February 2025
as an amendment to the GRLEP 2021	5,

- 41. To ensure development is balanced with the protection of the LGA's biodiversity and character, this Planning Proposal will incorporate the amendments proposed by the Biodiversity, Character and FSPA Planning Proposal.
- 42. Amendments to the GRDCP will also be prepared to support the proposed amendments to GRLEP, including but not limited to:
  - Introduce dwelling size requirements for multi dwelling housing and terraces in accordance with the DPHI's Low Rise Housing Diversity Design Guide,
  - Introduce setback requirements and design guidance for multi dwelling housing and terraces in the R2 zone.
  - Amend existing building envelope controls for multi dwelling housing in the R3 zone in response to any bonus FSR, and
  - Introduce setback requirements and design guidance for RFBs in the R3 zone.
- 43. Amendments to the GRDCP will be the subject of a separate process which is anticipated to be reported to Council following the receipt of a Gateway Determination from the DPHI.
- 44. Additionally, due to the increase in additional housing capacity proposed by this Planning Proposal, an amendment to Council's *Local Infrastructure Contributions Plan 2021*(Section 7.11 and Section 7.12) may be required to ensure new housing is accompanied by adequate local infrastructure.

#### **ATTACHMENTS**

Nil

See Cover Page for the list of attachment. Attachments are accessible on Council's website: <a href="https://www.georgesriver.nsw.gov.au/Development/Planning-Controls/Planning-Proposals/Planning-Proposal-for-Additional-and-Diverse-Housing">https://www.georgesriver.nsw.gov.au/Development/Planning-Controls/Planning-Proposal-for-Additional-and-Diverse-Housing</a>